MACKENZIE COUNTY

COMMITTEE OF THE WHOLE MEETING

AUGUST 17, 2021 10:00 AM

FORT VERMILION COUNCIL CHAMBERS



- www.mackenziecounty.com
- 4511-46 Avenue, Fort Vermilion
- office@mackenziecounty.com



MACKENZIE COUNTY COMMITTEE OF THE WHOLE MEETING

Tuesday, August 17, 2021 10:00 a.m.

Fort Vermilion Council Chambers

Fort Vermilion, Alberta

AGENDA

				Page
CALL TO ORDER:	1.	a)	Call to Order	i ago
AGENDA:	2.	a)	Adoption of Agenda	
ADOPTION OF PREVIOUS MINUTES:	3.	a)	Minutes of the July 13, 2021 Committee of the Whole Meeting	5
		b)		
DELEGATIONS:	4.	a)	Land Use Bylaw Update - 11:00 a.m.	11
		b)		
BUSINESS:	5.	a)	Solid Waste Review	187
		b)	Cheque Registers – July 12 – August 13, 2021 Electronic Funds Transfers July , 2021	193
		c)	MasterCard Statements – June 2021	195
		d)		
POLICY REVIEW:	6.	a)		
		b)		
CLOSED MEETING:			f Information and Protection of Privacy Act Division exceptions to Disclosure	
	7.	a)	Conditional Grant Agreement (s 25, s 27, s 29)	
		b)		
NEXT MEETING	8.	a)	Regular Council Meeting	

August 18, 2021 10:00 a.m. DATE:

Fort Vermilion Council Chambers

ADJOURNMENT: 9. Adjournment a)



REQUEST FOR DECISION

Meeting: Committee of the Whole Meeting

Meeting Date: August 17, 2021

Presented By: Colleen Sarapuk, Administrative Officer

Title: Minutes of the July 13, 2021 Committee of the Whole Meeting

BACKGROUND / PROPOSAL:

Minutes of the July 13, 2021 Committee of the Whole Meeting are attached.

OPTIONS & BENEFITS:

COSTS & SOURCE OF FUNDING:

SUSTAINABILITY PLAN:

COMMUNICATION / PUBLIC PARTICIPATION:

Approved Council Meeting minutes are posted on the County website.

POLICY REFERENCES:

RECOMMENDED ACTION:						
$\overline{\checkmark}$	Simple Majority		Requires 2/3		Requires Unanimous	
That the minutes of the July 13, 2021 Committee of the Whole Meeting be adopted as presented.						

MACKENZIE COUNTY COMMITTEE OF THE WHOLE MEETING

Tuesday, July 13, 2021 10:00 a.m.

Fort Vermilion Council Chambers Fort Vermilion, AB

PRESENT: Josh Knelsen Reeve

Peter F. Braun Councillor Cameron Cardinal Councillor

David Driedger Councillor– virtual (left at 11:00 a.m.)

Eric Jorgensen Councillor Anthony Peters Councillor

Lisa Wardley Councillor – virtual

REGRETS: Walter Sarapuk Deputy Reeve

Jacquie Bateman Councillor Ernest Peters Councillor

ADMINISTRATION: Len Racher Chief Administrative Officer

Byron Peters Director of Projects and Infrastructure

Jennifer Batt Director of Finance

Carrie Simpson Director of Legislative Services

Jeff Simpson Director of Operations

Caitlin Smith Manager of Planning and Development Colleen Sarapuk Administrative Officer/Recording Secretary

ALSO PRESENT:

Minutes of the Committee of the Whole Meeting for Mackenzie County held on July 13, 2021 in the Council Chambers at the Fort Vermilion County Office.

CALL TO ORDER: 1. a) Call to Order

Reeve Knelsen called the meeting to order 10:00 at a.m.

AGENDA: 2. a) Adoption of Agenda

MOTION COW-21-07-071 MOVED by Councillor Jorgensen

That the agenda be adopted with the additions:

5.f) RMA Member Visit

CARRIED

MINUTES FROM PREVIOUS MEETING:

3. a) Minutes of the June 22, 2021 Committee of the Whole Meeting

MOTION COW-21-07-072

MOVED by Councillor Wardley

That the minutes of the June 22, 2021 Committee of the Whole Meeting be adopted as presented.

CARRIED

DELEGATIONS:

4. a) None

BUSINESS:

5. a) RFP - Culvert Upgrades

MOTION COW-21-07-073

MOVED by Councillor Wardley

That the RFP for Culvert Upgrades be approved for

distribution as amended.

CARRIED

BUSINESS:

5. b) RFP - Tompkins Crossing - Ice Bridge

Construction

MOTION COW-21-07-074

MOVED by Councillor A. Peters

That the RFP for Tompkins Crossing – Ice Bridge Construction be approved for distribution as presented.

CARRIED

BUSINESS:

5. c) 5 Year Capital Plan Development

MOTION COW-21-07-075

MOVED by Councillor Cardinal

That the 5 year Capital plan be received for information.

CARRIED

Reeve Knelsen recessed the meeting at 10:55 a.m. and

reconvened the meeting at 11:12 a.m.

BUSINESS:

5. d) MasterCard Statements - May 2021

MOTION COW-21-07-076

MOVED by Councillor Braun

That the MasterCard statements for May 2021 be received for

information.

CARRIED

BUSINESS: 5. e) Cheque Registers – June 21 – July 9, 2021

Electronic Funds Transfers June , 2021

MOTION COW-21-07-077 MOVED by Councillor Jorgensen

That the cheque registers from June 21 – July 9, 2021, and Electronic Funds Transfers for June, 2021 be received for

information.

CARRIED

BUSINESS: 5. f) RMA Members Visit (addition)

MOTION COW-21-07-078 MOVED by Councillor Jorgensen

Requires unanimous

That the RMA executive members be invited to the District 4 Members Visit with the possible dates August 23, 25, or 26,

2021.

CARRIED

POLICY REVIEW 6. a) Bylaw 1229-21 School Zones and Other Speed

Zones

MOTION COW-21-07-079 MOVED by Councillor Braun

That Bylaw 1229-21 School Zones and Other Speed Zones be brought to Council for first reading with the amendments as

discussed.

CARRIED

CLOSED MEETING 7. Closed Meeting

NEXT MEETING DATE: 8. a) Committee of the Whole Meeting

August 17, 2021

10:00 a.m.

Fort Vermilion Council Chambers

ADJOURNMENT: 9. a) Adjournment

MOTION COW-21-07-80 MOVED by Councillor Jorgensen

That the July 17, 2021 Committee of the Whole meeting be adjourned at 11:55 p.m.

These minutes will be presented for approval on A	ugust 17, 2021.
Joshua Knelsen Reeve	Lenard Racher Chief Administrative Officer



REQUEST FOR DECISION

Meeting:	Regular	Council Meeting		
Meeting Date:	August	17, 2021		
Presented By	: Caitlin S	Smith, Manager of	Plan	nning and Development
Title:	Land Us	se Bylaw Update		
BACKGROUN	D / PROPOSA	<u>L:</u>		
Shawn Small v to Council.	vith O2 Plannir	ng and Design will b	e pr	esenting the draft Land Use Bylaw
OPTIONS & B	ENEFITS:			
COSTS & SOL	JRCE OF FUN	DING:		
SUSTAINABIL	ITY PLAN:			
COMMUNICATION / PUBLIC PARTICIPATION:				
POLICY REFE	RENCES:			
RECOMMEND	ED ACTION:			
Simple Maj	ority \square	Requires 2/3		Requires Unanimous
That the Land	Use Bylaw upd	ate be received for	infor	mation.





August 17, 2021



- 1. MDP Update & Discussion
- 2. LUB Update & Discussion
- 3. Fort Vermilion ARP Update
- 4. Next Steps



New Vision

Mackenzie County with a unique history of Indigenous communities, early western settlement, and Mennonite heritage is:

- an innovative and prosperous community located in a beautiful natural environment that is valued and protected for its recreational and economic opportunities;
- > an inclusive place where people live, work and visit supporting a diverse local economy through all stages of life; and
- > a resilient forward-thinking community that remains nimble and adaptable to a changing environment.

MDP Goals

- Supporting agricultural expansion and diversification
- Growing communities in a strategic and efficient manner
- Building regional partnerships towards mutual interests
- Responding to a changing environment
- Economic expansion and diversity

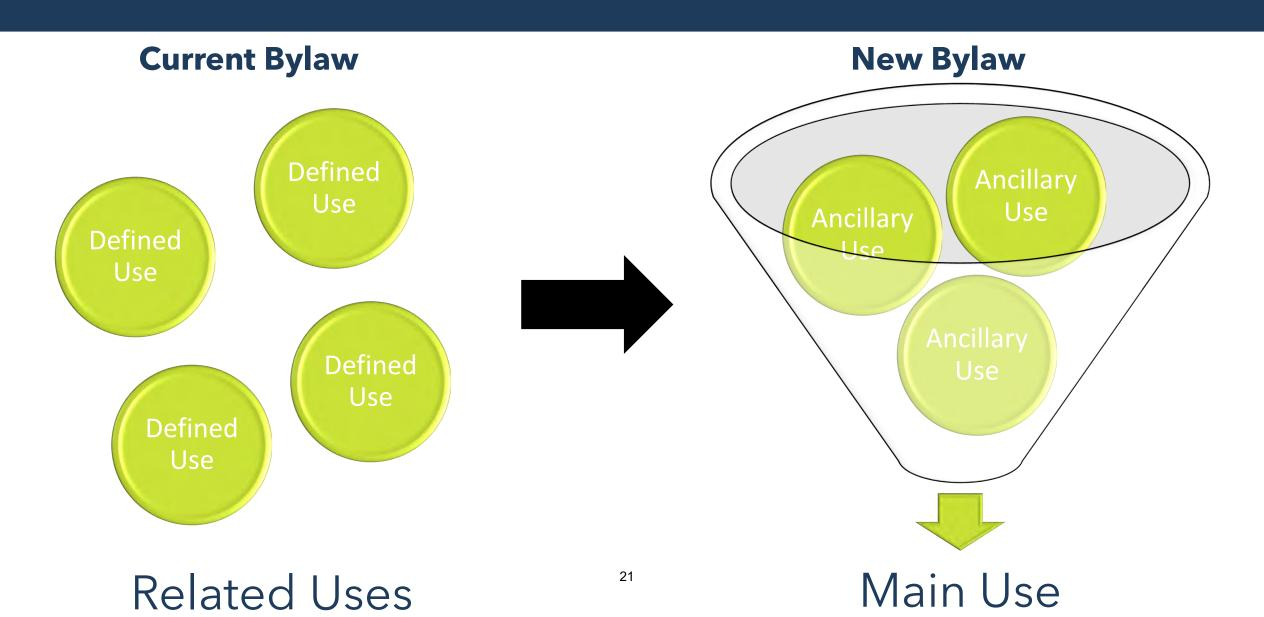
Next Steps

- County completes initial review of the draft MDP
- Draft MDP is circulated to the public and stakeholders
- Open house on the draft MDP

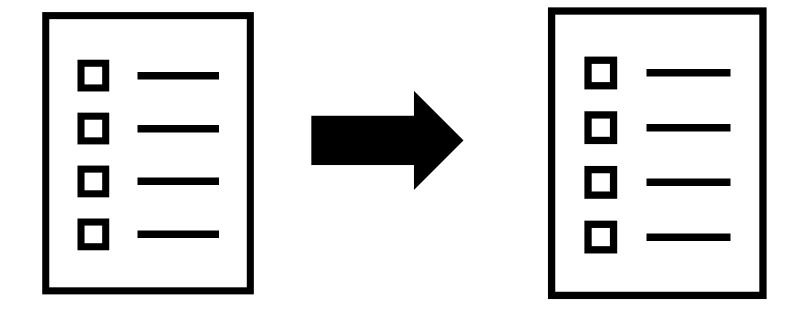


Land Use Bylaw Directions

- 1. Streamlined general regulations
- 2. Incorporated new bylaw amendments
- 3. Streamlined the Hamlet districts



Current New 36 Land Use Districts Streamlined Land Use Districts



Collapsed some of the land use districts and used a different approach to recognize the differences between the different hamlets and previous County feedback.

Land Use Bylaw Update

Highlighted Changes

- Combined the four Zama City land use districts into two combined districts
- Combined La Crete and Fort Vermilion districts together, included an overlay to allow additional AGLC regulated uses in Fort Vermilion
- Combined multiple industrial type uses into the light industrial use or heavy industrial use
- Combined agricultural type uşes into one agricultural use



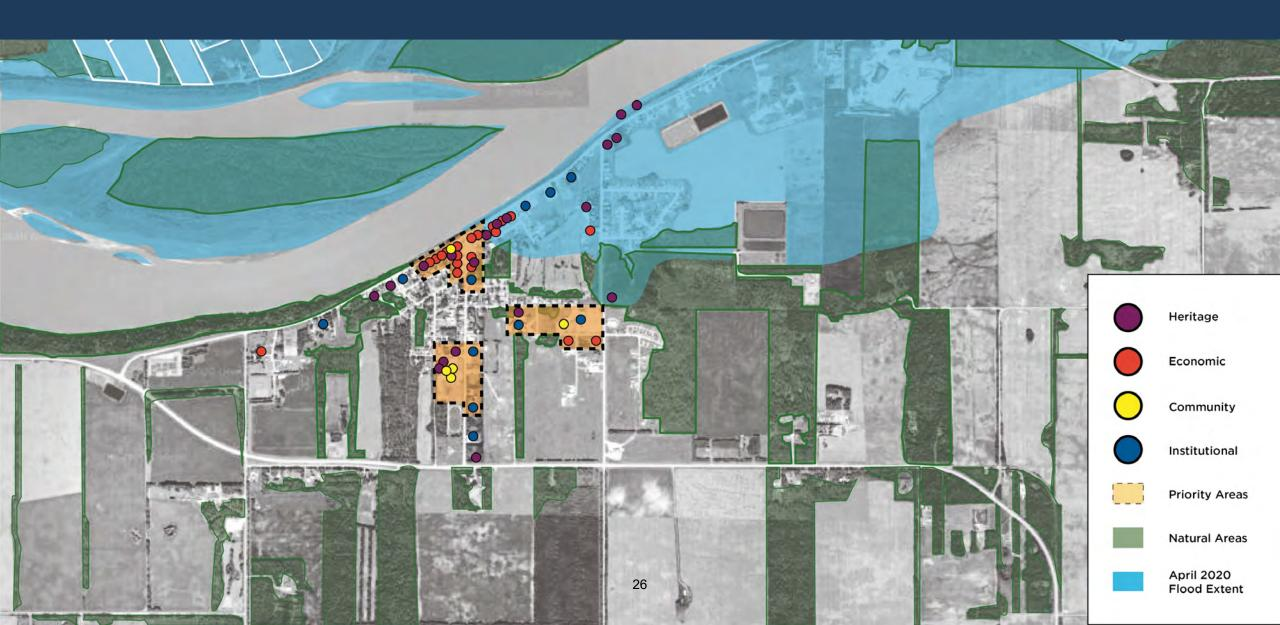
Fort Vermilion ARP Update

02

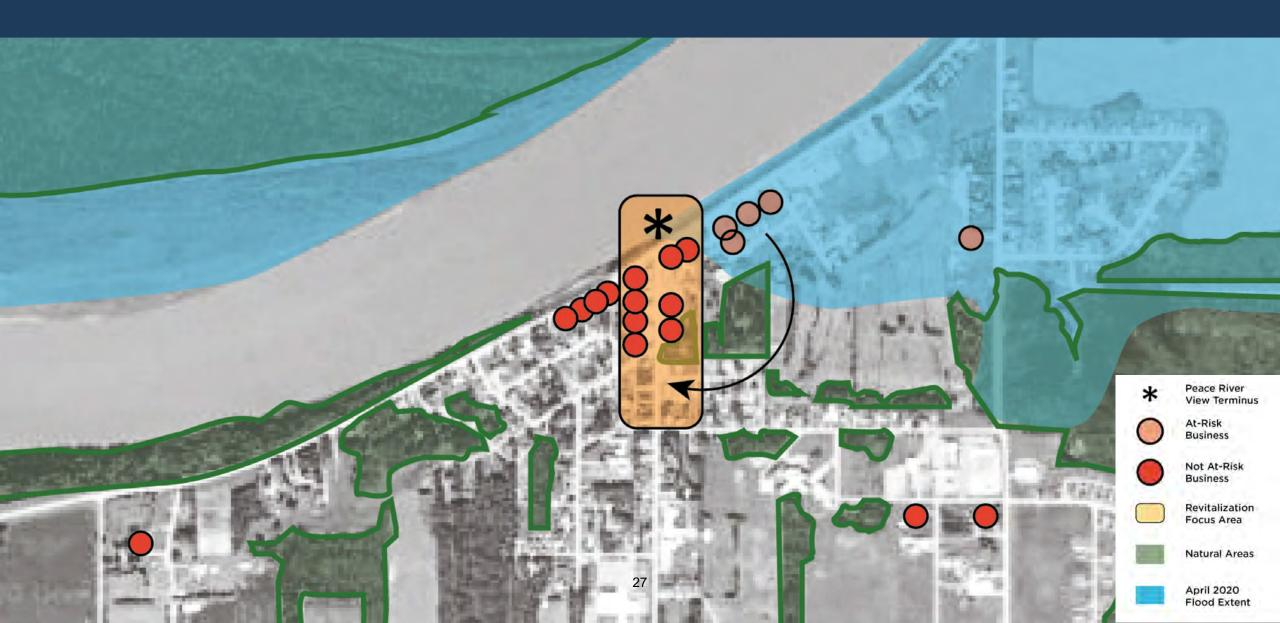
What We've Done

- Asset inventory complete
- Developed several ideas for engagement
- CCRF application submitted

Asset Inventory



CCRF Opportunities



Fort Vermilion ARP Update

Where We're At

- Covid-19 and slower Provincial government response to flood recovery have impacted original project timelines
- Background research and preliminary concept development are complete
- ARP is being developed so that future grant funding can be easily integrated into the plan
- ARP will respond to final MDP and LUB to ensure alignment

What's Next

- Fort Vermilion residents update (September)
- Draft ARP engagement (Early 2022)
- Council approval (Spring 2022)



02

Upcoming Open Houses

Tuesday, September 7, 2021 La Crete Sub-Office 6:00 p.m. – 8:00 p.m. Wednesday,
September 8, 2021
Mackenzie County
Corporate Office Fort Vermilion
6:00 p.m. - 8:00 p.m.

Thursday, September 9, 2021 Zama Sub-Office 6:00 p.m. – 8:00 p.m.



Questions?

Discussion?

Mackenzie County Land Use Bylaw

Table of Contents

1	Inte	rpretation	7
	1.1	General Purpose	7
	1.2	Authority	7
	1.3	Applicability	7
	1.4	Transition	7
	1.5	Rules of Interpretation	7
	1.6	General Definitions	8
	1.7	Use Definitions	20
2	Byla	aw Amendments	36
	2.1	Amendments to this Bylaw	36
	2.2	Bylaw Amendment Notification Requirements	37
	2.3	Requirement of a Land Use Bylaw Amendment Notification Sign	37
3	Sub	division and Development Authorities	40
	3.1	Development Authority	40
	3.2	Development Officers	40
	3.3	Municipal Planning Commission	
	3.4	Council	41
	3.5	Subdivision Authorities	41
	3.6	Subdivision and Development Appeal Board	41
	3.7	Inter-Municipal Subdivision and Development Appeal Board	41
4	Dev	elopment Permits	43
	4.1	Need for Development Permit	43
	4.2	Fees	43
	4.3	When a Development Permit is Not Required	43
	4.4	Non-Conforming Buildings and Uses	44
	4.5	Compliance Certificates	45
	4.6	Application for Development Permit	46
	4.7	Decision on Development Permit Applications	48
	4.8	Validity of Development Permits	49
	4.9	Referrals	50
	4.10	Variance of Authority	50
	4.11	Development Permit Conditions	50

	4.12	Permit Approval and Notifications	52
	4.13	Resubmission Interval	53
	4.14	Deemed Refusal	53
	4.15	Subdivision and Development Permit Appeals	53
5	Enf	orcement	55
	5.1	Contravention and Stop Orders	55
	5.2	Prohibitions	56
	5.3	Non-Compliance	56
	5.4	Warning Notice	57
	5.5	Right of Entry	57
	5.6	Offenses and Penalties	57
6	Ger	neral Regulations	58
	6.1	Applicability of General Regulations	58
	6.2	Drainage	58
	6.3	Accessory Building	58
	6.4	Animals	
	6.5	Building Demolition or Removal	60
	6.6	Building – Height, Design, Character and Appearance	61
	6.7	Building – Placement	61
	6.8	Businesses – Drive-Through	62
	6.9	Confined Feeding Operations	
	6.10	Sight Triangle	64
	6.11	Dangerous Goods	64
	6.12	Dugouts	64
	6.13	Dwelling Units per Parcel	65
	6.14	Easements/Rights-of ways	65
	6.15	Fences	66
	6.16	Flood Prone Lands (Flood Hazard Area and Pluvial Flooding)	66
	6.17	Private Garages	68
	6.18	Garden Suites and Secondary Suites	68
	6.19	Home Based Businesses	69
	6.20	Illumination	70
	6.21	Industrial Camps	71

6.22	Manufactured Homes	71
6.23	Objects Prohibited or Restricted in Yards	72
6.24	Pressure Vessel Storage	72
6.25	Private Sewage Treatment Systems	73
6.26	Projection over Yards	74
6.27	Recreational Vehicles	75
6.28	Recreational Uses	75
6.29	Residential Sales Centre	75
6.30	Service Stations and Bulk Fuel Storage	77
6.31	Setbacks from Sour Gas Facilities and Gas and Oil Wells	78
6.32	Setbacks from Railway Right-of-way	78
6.33	Setbacks from Slopes and Waterbodies	78
6.34	Shipping Containers	
6.35	Solar Farms	81
6.36	Swimming Pools and Hot Tubs	81
6.37	Tarp Shelters	82
6.38	Topsoil Removal	83
6.39	Tourist Homes	83
6.40	Township Road 1062 (88 Connector Road) Setback	83
6.41	Waste Management Setbacks	83
6.42	Wildland/Urban Interface Developments – Remote Areas	84
6.43	Zoning Overlay for NW 29-106-15-W5M	85
6.44	Zoning Overlay for Fort Vermilion Land Uses	86
6.45	Zoning Overlay for 100 Street in La Crete	86
6.46 Crete	Zoning Overlay for the Fort Vermilion (Wop May Memorial) Airport Vicinity and the L Airport Vicinity	
Lan	dscaping, Screening and Sound Barriers	89
7.1	Landscaping and Screening	89
7.2	Sound Barrier	90
Par	king	90
8.1	General Parking Requirements	90
8.2	Minimum Parking Stall Requirements	91
Sia	1 S	94

	9.1	General Requirements for Signs	94
	9.2	Illuminated or Electronic Message Signs	95
	9.3	Temporary Signs	95
	9.4	Sign Removal	96
1() La	and Use Districts	97
	10.1	Agricultural (A)	97
	10.2	Forestry (F)	99
	10.3	Country Residential (CR)(CRm)	100
	10.4	Country Residential 2(CR2)(CR2m)	
	10.5	Country Recreational (CREC)	
	10.6	Rural Industrial Light (RIL)	106
	10.7	Rural Industrial General (RIG)	108
	10.8	Airport (AP)	
	10.9	Institutional (I)	112
	10.10	Recreation 1 (REC1)	113
	10.11	Recreation 2 (REC2)	
	10.12	Remote Recreation (RR)	
	10.13	Urban Fringe (UF)	
	10.14	Direct Control 1 (DC1)	
	10.15	Direct Control 2 (DC2)	
	10.16	Hamlet Country Residential (H-CR)	
	10.17	Hamlet Residential 1A (H-R1A)	122
	10.18	Hamlet Residential 1 (H-R1)	123
	10.19	Hamlet Residential 1B (H-R1B)	124
	10.20	Hamlet Residential 2 (H-R2)	125
	10.21	Hamlet Residential 2A (H-R2A)	126
	10.22	Manufactured Home Community (MHC)	127
	10.23	Manufactured Home Subdivision (MHS)	129
	10.24	Hamlet Town Centre (H-TC)	130
	10.25	Hamlet Commercial Centre (H-CC)	. 134
	10.26	Hamlet Highway Commercial (H-HC)	. 137
	10.27	Hamlet Light Industrial (H-LI)	. 139
	10.28	Hamlet – Heavy Industrial (H-HI)	140

10.29	Zama City Mixed Use (Z-MU)	142
10.30	Zama City Residential-Business (Z-RB)144



1 Interpretation

1.1 General Purpose

1.1.1 The purpose of this Land Use Bylaw, entitled the Mackenzie County Land Use Bylaw and hereby known as "the *Bylaw*", is to regulate the use and *development* of land and *buildings* within Mackenzie County pursuant to Part 17 of the Act to achieve the orderly and economic *development* of land.

1.2 Authority

- 1.2.1 The provisions of this *Bylaw* apply to all lands and *buildings* within the boundaries of the *County*, pursuant to Division 3 of Part 17 of the Municipal Government Act.
- 1.2.2 This *Bylaw* comes into force and takes effect upon the date of its third reading. At that time, the former Land Use Bylaw 1066-17 as amended is hereby repealed.
- 1.2.3 No person shall commence any *development* within the *County* except in conformity with this *Bylaw*.

1.3 Applicability

- 1.3.1 Compliance with the requirements of this *Bylaw* does not exempt any person or entity from the requirements of any adopted statutory plan or federal or provincial regulation.
- 1.3.2 Nothing in this *Bylaw* affects the duty or obligation of a person to obtain a *development permit* as required by this *Bylaw* or to obtain any other permit, license or other authorization required by this or any other bylaw.
- 1.3.3 In addition to the requirements of this *Bylaw*, an applicant must comply with all federal, provincial and other municipal legislation.

1.4 Transition

1.4.1 An application for a *subdivision* or *development permit* commenced prior to adoption of this *Bylaw* shall be evaluated under the provisions of the *County's* Land Use Bylaw No. 1066-17 as amended.

1.5 Rules of Interpretation

- 1.5.1 The terms defined in this Section have specific, broader or different meanings than the usage and interpretation commonly found in the English dictionary, and thus, give rise to the need of this Section. The meanings of all terms and vocabularies used in this **Bylaw** shall be interpreted in accordance with the:
 - a. Municipal Government Act and the Statutes of Alberta to which this Bylaw refers;
 - b. Following Definitions; and
 - c. Common English dictionary in the event the above mentioned Section of

Definitions is silent.

- 1.5.2 Words used in the present tense include the other tenses and derivative forms; words used in the singular include the plural and vice versa; and the word "person" includes a corporation, firm, partnerships, trusts, and other similar entities as well as an individual. Words have the same meaning whether they are capitalized or not.
- 1.5.3 The words "shall", "must", and "is" require mandatory compliance except where a variance has been granted pursuant to the Act of this **Bylaw**.
- 1.5.4 All other words and expressions have the meaning respectively assigned to them in accordance with the *Act* and any other applicable Statutes of Alberta. Where such words are not defined in this *Bylaw*, or in the *Act*, the *Development Authority* shall make the interpretation.
- 1.5.5 Words that are italicized and bold denote terms defined in Section 1.6.
- 1.5.6 Words that are capitalized and bold denote uses defined in Section 1.7.
- 1.5.7 Metric measurements used within the *Bylaw* shall take precedence over all imperial values. Imperial measurements, shown in brackets are for reference purposes only.

1.6 General Definitions

The following words, terms and phrases, wherever they occur in this *Bylaw* have the meaning assigned to them as follows:

Abutting

means immediately contiguous to or physically touching, and when used with respect to a *lot* or site, means that the *lot* or site physically touches upon another *lot*, site, or piece of land, and shares a common property line.

Accessory Use

means a use customarily incidental and subordinate to the principal use of a site and is located on the same *parcel of land* as the principal use.

Act

means the *Municipal Government Act* and subsequent amendments thereto.

Adjacent

means land that abuts a *lot* or site, and land that would but a *lot* or site if not for a *road*, *lane*, walkway, watercourse, utility *lot*, pipeline right-of-way, power line, railway, or similar feature as shown in Figure 1.

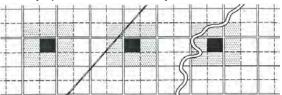


Figure 1. Adjacent lands

Area Structure Plan means a statutory plan, prepared and adopted pursuant to Section

633 of the *Act*, which addresses the future *development* of large

areas of land at a conceptual level of detail.

Basement means that portion of a *building* that is located wholly or partially

below grade, the ceiling of which does not extend more than 1.8m

(6.0ft) above finished *grade*.

Buffer/Screening means an area where trees, shrubs, hedges, berms, architectural

devices, walls, fences or other landscaping features are provided for the purpose of reducing adverse effects of the use(s) of land, **buildings** or activities on an **adjacent** area, property or use.

Building means anything constructed or placed on, in, over or under land but

does not include a *highway* or public roadway or a bridge forming part

of a *highway* or public roadway.

Building Demolition means the pulling down, tearing down or razing of a *building*.

Building Height means the vertical distance between the *grade* and the highest point of a *building* (shown in Figure 2), except those parts that are not essential to the structure of the *building*, such as a ventilating fan,

skylight, steeple, chimney, smoke stack, fire wall, flagpole, or other

similar elements.

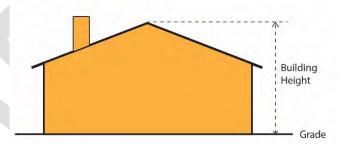


Figure 2. Measurement of Building Height

Building – Moved In means a residential, commercial or industrial constructed *building*

that is to be relocated from one property to another property.

Bylaw means the Land Use Bylaw for Mackenzie County that regulates the

use of land and **buildings** within the **County**.

Condominium Unit means, in the case of a *building*, a space that is situated within a *building* and described as a unit in a condominium plan by reference

to floors, walls and ceilings within the building.

In the case other than that of a *building*, a *condominium unit* means land that is situated within a *lot* described as a unit in a condominium plan by reference to boundaries governed by monuments placed

pursuant to the provisions of the *Surveys Act* respecting **subdivision**

surveys.

Council means the *Council* of Mackenzie County.

County means Mackenzie County.

Dangerous or Hazardous Goods means a product, substance or organism listed in the Dangerous Goods Transportation and Handling Act.

Deck means an unenclosed amenity area, of wood frame or other

> construction, which may be attached to a dwelling. The overall height of a raised deck is greater than 0.6m (2.0ft) measured from the finished *grade* to the underside of the supporting structure. A raised

deck is deemed accessory to the principal building.

Design Flood means a 1:100 flood, which is a flood that has a 1% chance of occurring in any given year. The 1:100 design flood is used to define

the floodway and flood fringe zones on flood hazard maps.

Development means:

a) An excavation or stockpile of earth and creation of either of them;

b) A **building** or an addition to or replacement or repair of a **building** and the construction or placing of any of them on, in, over or under land;

c) A change of use of land or a **building** or an act done in relation to land or a **building** that results in or is likely to result in a change in the use of the land or building; or

d) A change in the intensity of use of land or a *building* or an act done in relation to land or a **building** that results in or is likely to result in a change in the intensity of use of the land or building.

Development Authority

means a person or persons appointed by the *County* pursuant to Section 624 of the Act to administer the provisions of this Bylaw.

Development Permit

means a document permitting a *development*, issued by the *County* pursuant to this Bylaw.

Development Officer

means a person or persons appointed by the *County* pursuant to Section 624 of the *Act* to administer the provisions of this *Bylaw*.

Discretionary Use

means the use of land or **buildings** where a **development permit** may or may not be issued for certain purpose that is permitted by the **Development Authority** according to their discretionary judgment based upon the merits of the application.

Vehicle

Dismantled/Wrecked means a vehicle that is no longer licensed or in use and is unfit for operation by virtue of its exterior or mechanical condition.

Flood Fringe

means those lands outside of the *floodway* that is flooded or could be flooded during a 1:100 design flood.

Flood Hazard Area

means the area that would be inundated by floodwaters in 1:100 year flood event. The *flood hazard area* is typically divided into *floodway* and *flood fringe* zones and may also include area of *overland flow*.

Floodway

means the water channel and abutting lands that conveys water during a flood event. In this area during flooding, water flows are the deepest, fastest, and most destructive.

Floor Area

means the total *floor area* of every room and passageway contained in a **building** but excluding the **floor area** of:

- 1. Basement:
- 2. Attached Private Garage;
- 3. Accessory Building;
- Open porches;
- Patios;
- Open *deck*;
- Verandas; and 7.
- 8. Breezeways.

Fragmented Parcel

means a *parcel of land* that is separated from the balance of a quarter section or from a river lot by:

- 1. A natural watercourse;
- A railway;
- 3. A graded public roadway or *highway*;
- 4. An embankment; or
- 5. Other physical features, rendering the subject parcel impractical, in the opinion of the **Development Authority**, for farming or grazing independently, or as part of a large operation in conjunction with its neighbouring land.

Legally, a *fragmented parcel* is considered part of the quarter section it is located within.

Grade means the lowest of the average levels of finished ground adjoining each exterior wall of a *building*, except those localized, depressed areas designed for accommodating vehicle or pedestrian entrances. Hamlet means an area declared, by bylaw, by the **County** or designated by the Minister of Municipal Affairs as a *hamlet*. High Hazard Flood means the areas within the *flood fringe* with deeper or faster moving water than the rest of the flood fringe. Fringe means a primary or secondary *highway* or proposed *highway* that is Highway under the direction, control and management of the Provincial Government pursuant to the Public Highways Development Act. Inter-Municipal means a statutory planning document that is prepared and adopted, Development Plan pursuant to the Section 631 of the Act, by Councils of Mackenzie County and the Town of High Level or other municipalities within **County** boundaries. Inter-Municipal means a municipal planning commission, appointed pursuant to the **Planning** Section 626 of the *Act*, shared between Mackenzie County and Town

Inter-Municipal Subdivision and Development Appeal Board

Commission

means a joint board of individuals appointed pursuant to Section 627 of the *Act* that hears *subdivision* and *development* appeals, within the *Inter-Municipal Development Plan* area.

of High Level, or other municipalities within *County* boundaries.

Internal Subdivision Road

means a municipal **road** that is developed solely to provide legal and physical access to a multi- **lot subdivision** as shown in Figure 3.



Figure 3. *Internal Subdivision Road*

Land Use District

means a district listed under Section 10 of this *Bylaw* and delineated on one or more *land use district* schedules, in which only certain land uses may be allowed as either *permitted uses* or *discretionary uses* and in which specific requirements must be satisfied before *development* may proceed.

Lane

means a public right-of-way, which provides a secondary means of access to an area that is registered in Alberta Land Titles.

Livestock

means poultry, donkeys, mules, oxen, birds, horses, cattle, sheep, swine, goats, bison, specialty *livestock*, and / or fur bearing animals raised in captivity, sheep, elk, deer, wild boar, turkeys, ducks, geese and game production animals within the meaning of the *Livestock Industry Diversification Act*.

Lot means a:

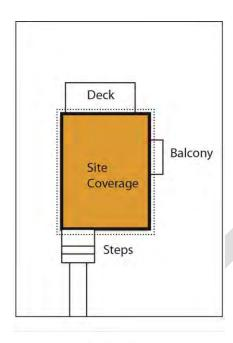
- a) Quarter section of land;
- b) River *lot* or settlement *lot* shown on an official plan, that is referred to in the *Surveys Act*, and is lodged in Alberta Land Titles;
- Part of a parcel where the boundaries of the part are separately described in a certificate of title other than by reference to a legal *subdivision*; or
- d) Part of a parcel where the boundaries of the part are described in a certificate of title by reference to a plan of **subdivision**.

Lot - Corner

means a *lot* situated at the junction of two or more intersecting roadways.

Lot Coverage

means the percentage of a *lot* area that is covered by all *buildings* on the same *lot* excluding the area covered by balconies, canopies, *deck* and the like as shown in Figure 4.



Public Road

Figure 4. Lot Coverage

Lot Depth

means the length of a straight-line that joins the middle of the *lot line – front* with the middle of the *lot line – rear* as shown in Figure 5.

Lot Line

means a legally defined property line of a lot.

Lot Line - Front

means the boundary dividing the *lot* from an *abutting* public roadway. In the case of a vacant *corner lot* the shorter *lot line* shall be the front *lot line* as shown in Figure 5. In the case of a *corner lot* with an existing *development*, the *lot line* where access is taken shall be the front *lot line*.

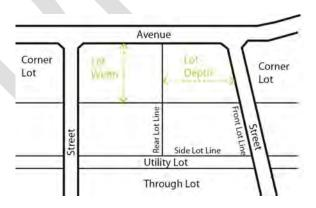


Figure 5. Lot Options

Lot Line - Rear

means the *lot line* that is opposite to the *lot line – front*.

Lot Line – Side means the *lot line* other than a *lot line – front* or *lot line – rear*.

Lot Width means the average horizontal measurement between the *lot line* - sides as determined by the *Development Authority* as shown in

Figure 5.

Municipal
Development Plan

means the Mackenzie County *Municipal Development Plan* adopted by *Council* in accordance with Section 632 of the *Act*.

Municipal Planning Commission

means Mackenzie County's *Municipal Planning Commission* appointed pursuant to Section 626 of the *Act*.

Non-Conforming Building or Use

means a **building** or use which lawfully existed or was under construction prior to this **Bylaw** becoming effective and does not conform to this **Bylaw**.

Panhandle/Flag Lot

means any parcel in the Agricultural District which gains access and **road** frontage through a narrow strip of land which is an integral part of the parcel as shown in Figure 6. The strip of land providing access shall be excluded in the total acreage size.

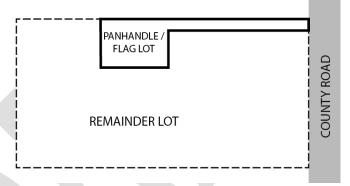


Figure 6. Panhandle Lot

Parcel of Land

means the aggregate of the one or more areas of land described in a certificate of title or described in a certificate of title by reference to a plan filed or registered in a land titles office.

Permanent Foundation

means a structure constructed or erected with a fixed location on the ground or attached to something having a fixed location on the ground with a foundational system or arrangement composed of, but not limited to footing, raft, or pole, and may include walls, light standards, fences and **Signs**, and renders the structure fixed and immovable.

Permitted Use

means the use of land or *building*, which is listed in the column, captioned *Permitted Use* in most *land use districts* appearing in this *Bylaw* and for which a *development permit* shall be issued upon an application having conformed to the provisions of this *Bylaw*. In addition, a *development permit* application shall be approved if the conditions of approval ensure that the *development* would conform to

the provisions of this Bylaw.

Pluvial Flooding

means a flooding or ponding event caused by excessive rainfall or seasonal runoff that occurs when the ground is unable to absorb the rainfall or runoff effectively, or urban drainage systems are overwhelmed by excessive water flow.

Principal Building

means a **building** where the main or principal use of the site is conducted.

Protected Flood Fringe

means the areas that could be flooded if dedicated flood berms fail or do not work as designed during the 1:100 *design flood*, even if they are not overtopped. *Protected flood fringe* areas are part of the *flood fringe* and do not differentiate between areas with deeper and faster moving water and shallower or slower moving water.

Recreational Vehicle

means a portable structure or vehicle designed as a *temporary* accommodation for travel, vacation, or recreation, including motor home, fold down camping trailer, truck camper, or fifth wheel travel trailer but does not include a manufactured home.

Registered Owner

means:

- a) The Minister responsible for the administration of land, in the case of land owned by the Crown in Right of Alberta or the Crown in Right of Canada; or
- b) The purchaser of a fee simple estate, registered against the certificate of title in the land, or any assignee of the purchaser's interest that is the subject of a caveat registered against the certificate of title; or
- The person registered under the *Province of Alberta Land Titles*Act as the owner of the fee simple estate in the land, in the absence of a person described in (b) above.

Renovations – Major

means any *structural alteration* to an existing *building* which includes enlarging or adding to the *building* and the enlargement of windows and/or doors.

Renovations - Minor

means any changes to an existing *building* such as changing nonweight bearing walls and routine maintenance which includes shingles, siding and the replacement of same sized windows and/or doors.

Road

means land shown as a **road** on a plan of survey that has been registered at Alberta Land Titles, or used as a public **road**, and includes a bridge forming part of a public **road** and any structure incidental to a public **road**, but does not include a **highway**.

Road Access means direct access to a *road* from a *lot*, or lawful means of access

satisfactory to the Subdivision Authority.

Satellite Dish and

Antennae

means a device that is designed for receiving communications or other signals from orbiting satellites and/or an amplifier designed for

receiving, magnifying and transferring signals.

Screening means a vertical physical barrier constructed out of typical building

materials used for purposes of containment or to prevent unauthorized

access, which serves as a visual screen.

Shared Parking means a site's parking supply may service more than one use on the

site. The total supply of parking spaces may be less than the sum of the total *Bylaw* parking requirement for all uses on the site and may occur through the proponent providing detailed information and analysis of one or more uses on the site having different individual peak demand times; employees / customers of one use on the site utilizing another use on the site; a customer coming to several different

uses on the site;

Sight Triangle means the triangle formed by a straight line drawn between two points,

one located along a front *lot line* and the second along a side *lot line* at a distance of 7.6m (25.0ft) from the point where the *lot lines*

intersect as shown in Figure 7.

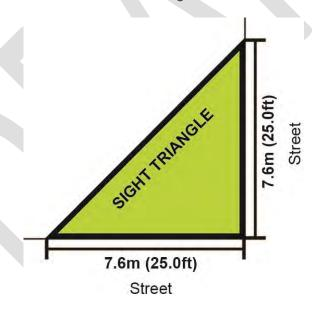


Figure 7. Sight Triangle

Spark Arrester

means a device which prevents the emission of flammable debris from combustion sources, such as internal combustion engines, fireplaces, and wood burning stoves.

Structural Alteration

means the construction or reconstruction of supporting elements of a *building* or other structure.

Subdivision

means the division of a *parcel of land* into one or smaller parcels by an instrument or plan of *subdivision* as defined in the Land Titles Act.

Subdivision and Development Appeal Board means a board of individuals, appointed pursuant to Section 627 of the **Act**, that hears **subdivision** and **development** appeals and renders a decision.

Tarp Shelter

means a *building* designed and constructed with a rigid frame that supports an exterior fabric covering and may also include some rigid exterior wall panels containing windows and/or doors.

Temporary

means a use or **building** which occurs from the date of the **development permit** approval for a length of time as specified in the permit approval by the **Development Authority**.

Temporary/Portable Unit

means non-permanent structure which may include portable classrooms and well site units.

Unsightly condition

means:

- a) A structure whose exterior shows signs of significant physical deterioration;
- b) Land that, in the opinion of the **Development Authority**, shows signs of serious disregard for general maintenance or upkeep; and
- c) Any other definition pursuant to the Unsightly Premises Bylaw as updated from time to time.

Unsubdivided land

means a quarter section, lake *lot*, river *lot* or settlement *lot* that has not been subdivided except for public use.

Water Body

means any location where water flows and / or is present, whether or not the flow or the presence of water is continuous, intermittent or occurs only during a flood, and includes but is not limited to wetlands and aquifers but does not include part of an irrigation works if the irrigation works is subject to a licence and the irrigation works is owned by the licensee, unless regulations specify that the location is included in the definition of a *water body*.

Yard

means the part of a *parcel of land* not covered by *buildings*, excluding land used for agricultural use.

Yard – Exterior Side

means a side *yard* that is *abutting* a public/private roadway as shown in Figure 8.

Yard – Front r

means a *yard* extending across the full width of a *lot*, and situated between the front *lot line* and the nearest exterior wall of the *principal building*. The minimum front *yard* depth is the shortest horizontal distance permitted between the front *lot line* of such *lot* and the nearest part of the *principal building* as shown in Figure 8.

Yard - Interior Side

means a side *yard* that is not *abutting* a public/private roadway as shown in Figure 8.

Yard - Rear

means a *yard* extending across the full width of a *lot* and situated between the rear *lot line* and nearest exterior wall of the *principal building*. The minimum rear *yard* is the shortest distance permitted between the rear *lot line* of such *lot* and the nearest part of the *principal building* as shown in Figure 8.

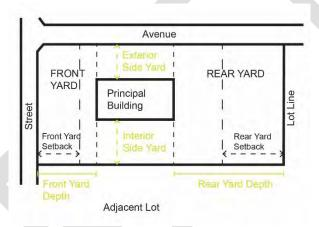


Figure 8 - Yard Setbacks

Yard - Setback

means the required distance from the property line to the nearest point of an exterior wall of the *building*.

1.7 **Use Definitions**

Abattoir

means a use or a **building**/facility used for slaughtering animals (livestock) and may include processing, packing, treating, storing and the sale of meat produced.

Accessory Building

means a **building** separate and subordinate to the **principal building**, the use of which is incidental to that of the *principal building* and is located on the same *parcel of land*. A **Private Garage** is not considered an Accessory Building.

Adult Entertainment Business

means a business operation lawfully permitted, which principally caters to the provision of erotic entertainment for persons 18 years of age or older and which is operated either as a principal or ancillary use. Includes but is not limited to the following: an establishment for exotic dancing, escort services, adult video/book/magazine stores. retail sex shops selling sexual aids, clothing and accessories, "topless" bars and similar uses.

Agricultural Service

means a business operation designed for selling and servicing farm Machinery Sales and implements and supplying parts.

Agricultural Supply Depot

means a facility that specializes in bulk storage and sale of agricultural products or other farm supplies but does not include the sale and storage of regulated solid and liquid fertilizers.

Agriculture

means

- a) those agricultural operations producing crops or *livestock*;
- b) fenced or enclosed land or **buildings** where **livestock** are confined for the purpose of growing sustaining, finishing or breeding by means other than grazing;
- c) *livestock* seasonal feeding and bedding sites, equestrian stables or any **building** intended to be used directly for agricultural use:
- d) a business carried out on a farm by the operator of the same farm as a business subordinate to the farming operation; and
- e) a commercial agricultural operation that may require large tracts of land, this may include greenhouses, market gardens, and sod farms.

Airport

means

a) any area of land or water, including frozen surfaces thereof, or other supporting surface used or intended to be used either in whole or in part for the arrival and departure and servicing of

aircrafts, aircraft passengers and air freight. Services provided may include but not be limited to **Airport** operations and administration, food and personal services, freight and baggage handling, as well as aircraft maintenance and repair:

- b) includes any *building*, installation or equipment in connection therewith, operated by the Department of National Defence or for which an **Airport** license has been issued by Transport Canada.
- may contain a residential unit containing one (1) or more habitable rooms that provide living accommodations as a temporary residence for emergency personnel.

Apiary

means a *development* consisting of beehives in which bees are kept or raised for the production of honey.

Assisted Living

means a residential use that provides accommodation with on site or off site supports for residents' day to day needs who require supervision to perform daily living tasks and may:

- a) contain Dwelling Units within a facility;
- b) contain administrative offices; and
- c) include medical care to the residents.

Auction Facility

means a **development** intended for the auctioning of **livestock**, goods and equipment, including the **temporary** storage of such **livestock**, goods and equipment.

Automotive Equipment and Vehicle Services, Major means the servicing, mechanical and body repair of automobiles, trucks, farm machinery, *recreational vehicles* and heavy equipment, and the sale, installation, servicing or storage of related accessories and parts. This includes truck, heavy equipment shops, body shops, and *recreational vehicles* repair shops.

Automotive Equipment and Vehicle Services, Minor means a *development* used for the servicing and mechanical repair of automobiles, light trucks, utility vehicles, motorcycles, snowmobiles, and similar vehicles and the sale, installation or servicing of related accessories and parts. This includes transmission shops, muffler shops, tire shops, automotive glass shops, and upholstery shops. Minor Automotive and Equipment Repair facilities may operate a Vehicle Wash as an *accessory use*.

Automotive Sales and Rental

means a **development** used for the retail sale, rental or lease of new or used automobiles, **recreational vehicles** and motorcycles, together with incidental maintenance services and sale of parts.

Bars and Neighbourhood Pubs means *development* where the primary purpose of the facility is the sale of alcoholic beverages to the public, for consumption within the premises or off the site. This use typically has a limited menu and minors are prohibited from patronizing the establishment during at least some portion of the hours of operation. Typical uses include neighbourhood pubs, bars, beverage rooms, and cocktail lounges.

Bed and Breakfast Business means a commercial business that is an *accessory use* to the residential uses of a dwelling which the occupant rents or leases a room or suites of rooms on a *temporary* basis, and which may include the provision of meals as part of or in addition to the fee paid for the room or suites of rooms. This does not include a *Hotel/Motel* or *Secondary Suite*.

Building Supply Centre

means a commercial retail establishment where *building* materials, household accessories, and other related goods are stored, offered, or kept for sale and may include outside storage.

Bulk Fertilizer Storage and/or Sales means a business operation that sells chemicals, in bulk, used for increasing the productivity of farm operations.

Bulk Fuel Storage and Distribution

means a *development* where refined or crude oil, fuel, or liquid is stored outdoors using storage tanks as regulated by the PTMAA and includes the storage of dangerous/hazardous substances, as defined by the Dangerous Goods Transportation and Handling Act. The *development* may include card-lock retail sales and facilities for cleaning, blending or packaging of bulk oil, fuel or chemicals, but does not include manufacturing of any of these products.

Bunkhouse

means a mobile residential *building* that provides basic living facilities and is used on a seasonal basis.

Bus Depot

means a *building* and associated facilities that provides passengers with facilities to embark / disembark on / from buses, and / or for the parking and storage of buses and related equipment.

Business Support Services means **development** used to provide support services to uses permitted or discretionary in a **Land Use District**. Such businesses may be characterized but not limited to the provision of support functions such as:

- a) Printing, duplicating, binding or photographic processing;
- b) Secretarial services;
- c) Office maintenance or custodial services:
- d) Security services;

- e) Sale, rental, repair, or servicing of office equipment, furniture and machines; and
- f) Sale, rental, repair or servicing of computers, cellular phones and fax machines.

Cabin

means a small, roughly built house, or hut used on a seasonal basis which does not exceed 46.45m² (500.0ft²).

Campground

means a *development* for recreational use with sites designated for lodgings in tents, *recreational vehicles*, or other similar accommodations. This may include **Cabins** and small retail service provided solely for the occupants of the campground at the discretion of the Development Authority.

Cannabis Grower

means a producer of cannabis that has obtained a federal license and is one who complies with the terms and conditions of that license.

Cannabis Retailer/Distributor means someone running a retail store licensed by the Province of Alberta where non-medical Cannabis and Cannabis Accessories are sold to individuals who attend the premises.

Cemetery

means a *parcel of land* that is used as burial grounds, excluding **Crematorium**, and is licensed by the appropriate Provincial Departments or Agencies.

Commercial School

means a *development* used for classroom oriented training and instruction in a specific trade, skill or service for the financial gain of the individual or company owning the school. Typical uses include secretarial, business, hairdressing, beauty, culture and dance or music schools.

Commercial School does not include industrial training facilities.

Commercial School, Industrial

means a *development* for training in an industrial trade, skill or services for the financial gain of the individual or company owning the school. Typical uses include industrial training schools that require the use of heavy equipment, machinery and large vehicle parking areas for training facility.

Communication Tower

means a structure and associated equipment that is used to convey communication, radio or television signals, and may include ancillary structures and is subject to Mackenzie County Policy DEV006 – Antenna System Siting Policy.

Community Pasture

Means the shared use of land for grazing animals.

Confined Feeding Operations

means fenced or enclosed land or *buildings* where *livestock* are confined for the purpose of growing, sustaining, finishing or breeding by means other than grazing and any other *building* or structure directly related to that purpose but does not include residences, *livestock* seasonal feeding and bedding sites, equestrian stables,

auction markets, race tracks or **Exhibition Grounds**. The Agricultural Operation Practices Act shall define the minimum size and number of a **Confined Feeding Operation**.

Contractor Services with Outdoor Storage

means a *development* used for commercial and industrial service support and construction. Typical uses may include oilfield support services, cleaning and maintenance contractors, *building* construction, surveying, landscaping, electrical, excavation, drilling, heating, plumbing, paving, *road* construction, sewer or similar services of a construction nature which require on-site storage space for materials, mobile equipment or vehicles normally associated with the contractor. Any sales, display, office or technical support service areas are an *accessory use* to the principal use.

Contractor Services without Outdoor Storage

means a *development* used for the provision of electrical, plumbing, heating, painting, catering and other contractor services, and the accessory sales of goods normally associated with the contractor services where all materials are kept within an enclosed *building*.

Crematorium means a *building* used for the cremation of deceased persons or animals.

means a **development** used to provide care and supervision for children, but not overnight accommodation, in accordance with the *Early Learning and Child Care Act*. Typical uses are day care centres and nursery schools but does not include a private babysitting facility.

means a facility that provides care for children operated in connection with a residential use, in accordance with the *Early Learning and Child Care Act*. This includes facilities where children's care is an *accessory use* to the primary residential use. No overnight care is provided.

means the excavation of lands resulting in manmade features that entrap water and includes excavations for a water supply and borrow pits.

means a residential *building*, containing individual suites on multiple stories, consisting of three or more **Dwelling Units** or one to three **Dwelling Units** if the ground floor of such *building* is a commercial use, having a shared entrance or their own independent access as shown in Figure 9.

Cromotorium

Day Care Facility

Day Care Home

Dugout

Dwelling – Apartment

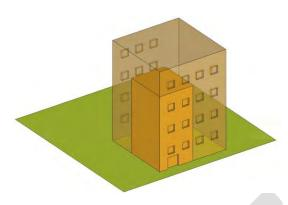


Figure 9. Dwelling – Apartment

Dwelling – Duplex

means a *building* that is divided vertically into two **Dwelling Units** side-by-side and separated from each other by a common wall extending from the foundation to the roof and not attached to any other residential *buildings* as illustrated in Figure 10.



Figure 10. Dwelling - Duplex

Dwelling – Group Home means a facility that provides special care for individuals who are in need of adult supervision, and that is licensed by the appropriate public authority. A group home located within a residential type *land use district* or which is *adjacent* to a residential *land use district* shall be limited to six (6) persons excluding staff and shall be located in a *building* designed as a dwelling.

Dwelling – Multi-unit

means a residential *building* in any configuration, containing three or more **Dwelling Units** or two to three **Dwelling Units** if the ground floor of such *building* is a commercial use, having a shared entrance or their own independent access. **Manufactured Home - Mobile** units or *recreational vehicles* may not be converted to a **Dwelling - Multiunit**.

Dwelling - Row

means a minimum of three **Dwelling Units** constructed in a row and divided vertically by common walls, and each of which has a separate entrance at ground level as shown in Figure 11.



Figure 11. Dwelling - Row

Dwelling – Single Detached

means a *development* consisting of only one **Dwelling Unit** which is separate from any other **Dwelling Unit** or *building*, but does not include a **Manufactured Home – Mobile**.

Dwelling – Stacked Row Housing

means a dwelling that includes three (3) or more **Dwelling Units** arranged two deep, either vertically so that **Dwelling Units** are placed over others, or horizontally so that **Dwelling Units** are attached at the rear as well as at the side. Each **Dwelling Unit** shall have separate and individual access, not necessarily directly to *grade*, provided that no more than two **Dwelling Units** may share access to *grade* as illustrated in Figure 12.

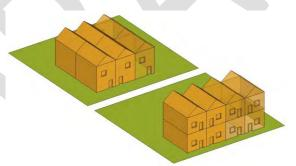


Figure 12. Dwelling – Stacked Row Housing

Dwelling Unit

means a residential unit containing one (1) or more habitable rooms that provide living accommodations and is intended as a permanent residence, as an **accessory use**, to a non-residential principal use.

Education Facility

means a *development* that is publicly supported and involves public assembly for education, training or instruction purposes, and includes dormitories and the administration offices required for the provision of such services on the same site. Typical uses include, but are not limited to, public and separate schools, community colleges, universities, and technical and vocational schools, but do not include **Commercial Schools**.

Emergency Services Facility

means a *development* which is required for the public protection of persons and property from injury, harm or damage together with the incidental storage of equipment and vehicles, which is necessary for the provision of emergency services. An **Emergency Services**Facility may include provisions for overnight accommodation as an *accessory use*. Typical uses include police stations, fire stations, emergency medical services and ancillary training facilities.

Entertainment Establishment, Indoor means a commercial *development* providing recreational entertainment facilities within a *building* such as movie theatres, billiard parlours, electronic games arcades and bowling alleys, but does not include gambling machine establishments.

Enviro – Tank

means a self-contained tank designed for temporary storage of fuel which may include gasoline or diesel. An **ENVIRO – TANK** does not include **BULK FUEL STORAGE AND DISTRIBUTION**.

Equipment Rental Facility

means a commercial establishment principally involved in the renting of equipment.

Exhibition Facility

means areas that are used for the public display of art objects, industrial achievements, agricultural products, merchandise, articles, skills, innovations or information within a facility.

Exhibition Grounds

means areas that are used for rodeos, amusement rides, jamborees, and other similar uses in outdoor open areas.

Extensive Recreational Use means the use of land for recreational activities that require large tracts of land in a rural setting, having natural physical features, conducive to hunting, trail riding, all-terrain vehicle exercises, hiking and other similar activities.

Forest Based Industry

means an industrial operation that manufactures wood products, and that may include storage *yards*, lumber re-manufacturing facilities, oriented strand board plants, pulp mills and sawmills.

Funeral Home

means a place where funerals are held and / or deceased persons are kept or prepared for burial or cremation.

Garden Suite

means a secondary **Dwelling Unit** detached from and located on a *parcel of land* on which there is already a principal **Dwelling Unit** located on the same *yard*, accessible by the same driveway. A **Garden Suite** is to only be accessory to the principal **Dwelling Unit** and may have a maximum size of 45m² (484ft²).

Government Service

means a *development* providing Crown Corporation, or municipal, provincial or federal **Government Services** directly to the public. Typical uses include but are not limited to municipal offices, taxation offices, courthouses, postal stations, staffing and employment offices, school board office, first nation services, health authority office, and social service offices, which result in a significant client visitation. It

does not include essential public services, correctional centres and schools.

Grain Elevator

means a structure that is used for storing grain and is usually located in such a manner to take advantage of a rail or truck loading facility.

Health Service

means a *building* or structure where a professional health practitioner(s), including but not limited to doctors, dentists, optometrists, acupuncturists, naturopaths, chiropractors, physiotherapists and counsellors, excluding veterinarians, provide diagnosis, mental health services, and treatment to the general public without overnight accommodations. Medical and health offices include such uses as x-ray and other diagnostic services as well as minor operating rooms and uses accessory to the provision of medical and health services.

Home Based Business Medium means a business owned and operated by the resident residing on the site which may consist of an office attached to the principal dwelling or within the principal dwelling or within a shop.

Commercial vehicles associated with a **Home Based Business Medium** shall be restricted to no larger than 2 tonnes. No large commercial equipment such as excavators, bulldozers or tractor/trailer units shall be allowed.

Home Based Business Minor means an occupation, trade, profession or craft carried on by an occupant of a **Dwelling Unit** on the site and is considered as an *accessory use* to the residential or agricultural use of the property, and does not change the character thereof.

Hospital

means an institutional *development* used to provide in-patient and out-patient health care to the public. Typical *developments* may include a community health centre, accommodation for the overnight care of patients, eating establishments, offices and any other uses which are accessory to the principal use.

Hotel/Motel

means

- a) the provision of rooms or suites in a commercial development for temporary sleeping accommodation where the rooms have access from a common interior corridor and may be equipped with individual kitchen facilities; or
- a development divided into self-contained sleeping or Dwelling Unit, each with a separate exterior entrance and convenient access to on-site parking.

May include food services, meeting rooms, and **Personal Service Establishment**.

Industrial Camp

means a residential complex used to house camp workers and may include mobile residential units and eating, recreational, and other

basic, supportive facilities, and meets the approval of all applicable agencies.

Industrial Use, General

means the manufacturing, processing, assembling, cleaning, repairing, servicing, testing, storage, warehousing, distribution or shipment of materials, finished goods, products or equipment primarily within an enclosed *building* and involves limited outdoor storage where no nuisance factor is created or apparent outside of the *building*. Warehousing may include an office space and ancillary retail sales. General industrial use does not include uses listed under *Industrial Use*, *Heavy*.

Industrial Use, Heavy

means the manufacturing, processing, assembling, cleaning, repairing, servicing, testing, storage, warehousing, distribution or shipment of concrete, asphalt, gravel, cement, lime, brick, tar or forestry products that involves extensive outdoor storage and / or preparation areas and create nuisance factors that are incompatible with non-heavy industrial land uses.

Kennel

means a premise where a number of dogs and / or cats are maintained, boarded, bred, trained, or cared for in return for remuneration or kept for purposes of sale.

Manufactured Home – Mobile

means a dwelling that is constructed with a heavy transport chassis that allows for the permanent or *temporary* attachment of a hitch and wheel assembly to enable the relocation of the dwelling. A **Manufactured Home – Mobile** may be a single structure (single-wide) or two parts which when put together (double-wide) comprise a complete dwelling. A **Manufactured Home – Mobile** may not be transformed into another dwelling type.

Manufactured Home – Modular

means a dwelling which is prefabricated or factory built, and which is assembled on the parcel in sections, but such sections or units have neither chassis, running gear, not its own wheels, and the sections may be stacked vertically, or placed side-by-side and is similar in appearance and profile to a conventional home. This does not include a **Dwelling – Single Detached**, **Manufactured Home - Mobile** or **recreational vehicle**.

Manufactured Home Community

means a *parcel of land*, under a single ownership for accommodating manufactured homes on *lots*, which are rented by the park operator to individuals. This may include a facility containing an office responsible for the management, provisions of utilities, improvements of facilities, and maintenance of amenities of a *Manufactured Home Community* and may include a common laundry facility, indoor/outdoor storage area and a residence for the park manager.

Manufactured Home Sales and Service

means a business operation for selling and servicing manufactured homes

Manufactured Home Subdivision

means a registered **subdivision** where manufactured homes are permitted on **lots** owned by individuals, and where the responsibility of property maintenance rests with individual **lot** owners.

Museum

means a place or **building** in which works of artistic, historical, archaeological, and scientific value are cared for and exhibited.

Natural Resource Extraction

means the extraction of natural resources and raw materials, including oil and gas, peat, metallic minerals, non-metallic minerals (such as coal, limestone, gypsum, granite,and salt), gravel, sand, clay and reclamation of the site. **Natural Resource Extraction** may include the stripping of topsoil, overburden, loading and hauling of product off-site but does not include processing of natural resources.

Natural Resource Processing means the processing of natural resources and raw materials, including, oil and gas, peat, metallic minerals, non-metallic minerals (such as coal, limestone, gypsum, granite and salt), gravel, sand or clay. This may include an asphalt plant.

Oil and Gas Facilities

means the facilities used for the extraction, processing or manufacturing of oil and gas products.

Oilfield Service

means a *development* that provides cleaning, servicing, repairing or testing of materials, goods and equipment normally associated with the oil and gas industry and may include the storage or shipping of such materials, goods and equipment, including petrochemical products and supplies provided such storage is in accordance with all applicable provincial and federal statutes. This definition applies to oil and gas industry support operations and includes, but is not limited to, seismic and surveying, well servicing, pipeline contractors and welding operations.

Park

means land set aside for open space and recreational purposes and designated as **Park** or recreational area by **Council**.

Park Model

means a recreational unit that is meant for seasonal use and conforms to the Canadian Standards Association standard Z-240 for *recreational vehicles* and the Alberta Building Code.

Personal Service Establishment means a *development* where personal services related to the care and appearance of the body, or the cleaning and repair of personal effects are provided to individuals. This may include, but are not limited to, barbershops, hairdressers, beauty salons, tailors, dressmakers, shoe repair shops, dry cleaners, and laundromats.

Petroleum Facility

means petroleum infrastructure such as oil / gas pipelines, gas plants, refinery, well battery, and compressor stations.

Place of Worship

means a *development* used by a religious organization for worship and related religious, philanthropic, or social activities including

rectories, manses, and **Accessory Buildings**. Typical uses include churches, chapels, mosques, temples, synagogues, parish halls, convents and monasteries, and any uses which are accessory to the principal use.

Pressure Vessel Storage means a closed container designed to store gases or liquids at a pressure different from the ambient pressure.

Private Club

means an indoor *development* used for the meeting, social, or recreational activities of members of a philanthropic, social service, non-profit, athletic, business or fraternal organization. This may include rooms for eating and general assembly.

Private Garage

means

- a) an accessory use where a portion of the principal building, in the case of an attached garage, including a carport, is used in conjunction with a dwelling principally for the private parking or storage of motor vehicles for personal transportation and recreation; or
- an Accessory Building that is not attached to the *principal building* and is used in conjunction with a dwelling principally for
 the private parking or storage of motor vehicles for personal
 transportation and recreation.

Professional, Financial, Office and Business Service means a *development* primarily used for the provision of professional, management, administrative, consulting, and financial services. Typical uses include the following and similar uses as offices of lawyers, accountants, engineers, planners, and architects; offices for real estate and insurance firms; clerical, secretarial, employment, telephone answering, and similar office support services; banks, credit unions, loan offices and similar financial uses; printing establishments, film processing establishments, janitorial firms and business equipment repair shops.

Public Utility

means a *development* used to provide one or more of the following for public consumption, benefit, convenience or use; water; wastewater or storm water; public transportation operated by or on behalf of the *County*; communication; drainage ditch; natural gas; electric power; or heat. It includes *buildings* required to operate a *Public Utility*.

Recreation Service, Indoor

means facilities within an enclosed *building* for sports, active recreation and performing and cultural arts. Typical uses include but are not limited to arenas, riding arenas, curling rinks, athletic clubs, health and fitness clubs, gymnasiums, swimming pools, rifle ranges, bowling alleys, and racquet clubs. This does not include gaming facilities.

Recreation Service, Outdoor means *development* providing facilities for sports and active recreation conducted outdoors. Typical facilities include, but are not limited to golf courses, miniature golf establishments, driving ranges, ski hills, ski jumps, sports fields, outdoor tennis courts, unenclosed ice surfaces or rinks, boating facilities, Scout/Guide camps, religious outdoor retreat camps and parks, paint ball parks, motocross tracks, riding arenas, and trail stables/riding.

Recycling Depot

means a *development* where bottles, cans, newspapers, and similar non-hazardous household goods are bought, sold, and temporarily stored for reuse, or dropped off or delivered by the public or by a contractor, or collected for recycling, and where all storage is contained within an enclosed *building* or an enclosed compound.

Residential Sales Centre means a permanent or *temporary building* or structure used for a limited period of time for the purpose of marketing residential land or *buildings* and does not include a **Dwelling Unit**.

Restaurant

means a *development* where the primary purpose of the facility is the sale of prepared foods to the public, for consumption within the premises or off the site. Minors are never prohibited from any portion of the establishment at any time during the hours of operation.

Retail

means a *development* used for the retail sale of groceries, beverages, household goods, furniture and appliances, clothing, home improvement supplies, garden supplies, printed matter, confectionery, tobacco, pharmaceutical and personal care items, automotive parts and accessories, office equipment, stationery and similar goods from within an enclosed *building*.

Retail – Garden Centre means a use where gardening products, plants, seeds, shrubbery, trees and other gardening related products are sold to the public from a permanent or *temporary* structure, or specifically identified outdoor areas for the storage, display and sale of plants and products.

Retail - Liquor

means a store that sells alcoholic beverages and products for consumption outside the store premises.

Rifle/Skeet Range

means an area or **building** where the controlled use of firearms is permitted for the purpose of target practice.

Salvage Yard

means a facility for the storage, processing, or trans-shipment of derelict vehicles, machinery, scrap metal, and similar materials for sales.

Secondary Suite

means

a) a use containing two or more rooms used or to be used as a
 Dwelling Unit which includes cooking facilities and is created in a
 Dwelling – Single Detached, Dwelling - Duplex or a detached

 Private Garage; and

b) intended for *temporary* or long-term residency by a tenant. A **Secondary Suite** shall have a separate entrance directly from the outside or through a common area inside, or both.

Self-Storage 1

means a use where goods are stored in a *building* on a small scale; where the *building* is made up of separate compartments and each compartment has separate access that may be available to individuals for the storage of personal items. A **Self-Storage 1** facility may also include the administrative functions associated with the use;

Self-Storage 2

means a use where goods are stored in a *building* on a large scale; where the *building* is made up of separate compartments and each compartment has separate access that may be available to individuals for the storage of personal items. Storage of items such as RVs and boats, either indoors or outdoors, is permitted within this facility. A **Self-Storage 2** facility may also include the administrative functions associated with the use.

Service Station – Major

means a *development* that caters to large commercial vehicles such as semi-trucks and trailers as well as intermediate sized vehicles and passenger vehicles. This use may include a **Restaurant**, **Bulk Fuel Storage and Distribution**, vehicle towing services, **Hotel/Motel** and similar uses provided that these are accessory to the operation of a **Service Station – Major**.

Service Station - Minor means a *development* used for retail sales of vehicular fuels, tires, batteries and similar accessories, and includes minor servicing and washing of vehicles. This use may include **Retail** and vehicle towing services as *accessory uses*.

Shipping Container

means a steel shipping container for use accessory to the *principal building*/use as shown in Figure 13.



Figure 13. Shipping Container

Shop - Commercial

means an accessory structure intended for the use of commercial or industrial type *development* but does not include a **Shop – Farm**.

Shop – Farm

means an accessory structure intended to store or maintain farm equipment but does not include a **Dwelling Unit**, **Private Garage**,

Shop – Commercial, **Shop – Personal** or buildings for use in **Confined Feeding Operations** or a barn. This does not include commercial or industrial uses.

Shop – Personal

means an accessory structure on a residential property intended for personal use.

Sign

means an object, structure or device used for the purpose of identification or advertising or to call attention to any person, matter, thing or event or to give direction.

Solar Farm

means an installation of solar panels to collect solar energy, for commercial sale to off-site customers, that are stand-alone assemblies mounted on racking on the ground.

Tourist Home

means a dwelling unit operated as a *temporary* place to stay, with or without compensation, and includes all vacation rentals of a dwelling unit. The characteristics that distinguish a **Tourist Home** from a dwelling unit used as a residence may include any of the following:

- a) The intent of the occupant to stay for short- term vacation purposes rather than use the property as a residence;
- b) The commercial nature of a **Tourist Home**;
- c) The management or advertising of the dwelling unit as a **Tourist Home** or "vacation property"; or
- d) The use of a system of reservations, deposits, confirmations, credit cards or other forms of electronic payment.

Tourist Information Facility

means a facility whose primary function is to provide information on roads, directions, attractions, accommodations, or other tourist-related materials.

Veterinary Clinic

means a business establishment where medical care and treatment of animals are provided by licensed veterinarian and other supportive staff, and may include a **Kennel** and/or compound.

Waste Management

means a site used primarily for the storage, processing, treatment and disposal of solid and liquid wastes, which may have adverse environmental impact on sites either *abutting* or in the vicinity by virtue of potential emissions and appearance. Typical uses include sanitary landfills, garbage transfer and compacting stations, facilities for the recycling of materials (including **Recycling Depots**), incinerators, sewage lagoons and similar uses.

Waste Transfer Station

means a place where specified waste is temporarily stored and later transported to other location for disposal in a regional landfill.

Woodlot Management means the activities related to the management of wooded areas that are purposely designated and restricted for growing and harvesting trees for commercial use.



- 2 Bylaw Amendments
- 2.1 Amendments to this Bylaw
- 2.1.1 The *County* may at any time initiate an amendment to this *Bylaw*.
- 2.1.2 A person may make an application to the **Development Authority** to amend this **Bylaw**.
- 2.1.3 The application shall include:
 - a) The prescribed application form, properly completed and signed;
 - b) A statement of the specific amendment requested and the reasons for the amendment; and
 - c) An application fee, as established by the *County*.
- 2.1.4 If the amendment involves the re-designation of land to a different land use district, the application shall contain:
 - a) A current copy of the certificate of title for the subject property;
 - b) Written authorization from the registered owner(s) of the subject lands;
 - c) A statement indicating the proposed use of the subject property;
 - d) A properly dimensioned map describing the affected site to the satisfaction of the **Development Authority**;
 - e) An Area Structure Plan where required by the Development Authority; and
 - f) Such additional information as the **Development Officer** may require to evaluate the application, including but not limited to aerial photography, environmental impact assessment, environmental audit, soil tests, hydro-geological analysis, and geotechnical reports.
- 2.1.5 In order to ensure a firm commitment for *development* has been received, rezoning applications involving rural *residential* developments shall provide the following:
 - a) An *Area Structure Plan* for multi-lot subdivisions;
 - b) A minimum of 10 parcels per rezoning application, or where the total area to be rezoned is less than 20.2 hectares (50 acres), the total developable area must be subdivided. Where the lands contain proven water body/wetlands and/or topographical challenges that prevent the minimum of 10 lots from being created, the minimum number of lots may be decreased;
 - c) The **subdivision** must have legal access that meets **County** standards; and
 - d) Where the existing municipal road is not up to the standard required for the parcel,

a road request or upgrade must be part of the **subdivision** application.

- 2.1.6 Where an application for an amendment to this *Bylaw* has been refused, the submission of another application to amend this *Bylaw* for the same parcel and same or similar amendment may not be made by the same or any other applicant for at least six (6) months after the date of the *Bylaw* being defeated by *Council*.
- 2.2 Bylaw Amendment Notification Requirements
- 2.2.1 After first reading being given to a bylaw to amend this *Bylaw*, the administration shall:
 - a) Arrange for notice of a public hearing to be published in two (2) issues of a newspaper circulating in the *County*, the publication date of the second issue being not less than five (5) days prior to the commencement of the public hearing in a manner outlined in Section 606 of the *Act*; and
 - b) Mail a notice of the public hearing to any neighbouring landowners who, in the opinion of the *Development Authority*, may be affected by the proposed amendment.
- 2.2.2 If a **Bylaw** amendment provides for a change of district or district provisions, administration shall mail a public hearing notice, not less than fourteen (14) days preceding the public hearing date, to:
 - a) The applicant;
 - b) The *registered owner(s)* of the land if not the applicant and the *registered owner(s)* of adjacent land;
 - c) An adjacent municipality if the subject amendment lands are adjacent to another municipality; and
 - d) Any other authorities or persons who, in the opinion of the **Development Authority**, may be affected.
- 2.2.3 A public hearing notice regarding a **Bylaw** amendment shall contain the following information:
 - a) The date, time, and place of the public hearing;
 - b) The purpose of the proposed Bylaw;
 - c) Map depicting the location of the subject property;
 - d) The address where a copy of the proposed Bylaw and any applicable public document may be inspected; and
 - e) The procedure to be followed at the public hearing.
- 2.3 Requirement of a Land Use Bylaw Amendment Notification Sign

- 2.3.1 Within fourteen (14) days of an application to amend this **Bylaw** being deemed complete by the **Development Authority**, the applicant shall post a Land Use Bylaw Amendment Application Notification Sign on the subject property.
- 2.3.2 A Land Use Bylaw Amendment Application Notification Sign shall:
 - a) Have a maximum height above ground of 3.0m (9.8ft);
 - b) Have a surface size of 1.2m (3.9ft) in height and 1.2m (3.9ft) in length; and
 - c) Be positioned within the subject property line in a location visible from a public roadway.
- 2.3.3 Land Use Bylaw Amendment Application Notification Signs shall display the following information, as per Figure 14:
 - a) The legal description and municipal address of the subject property;
 - b) The present *land use district* of the subject property;
 - c) The proposed *land use district* of the subject property; and
 - d) The contact information of the *County* in bold large font.

PROPOSED LAND USE BYLAW AMENDMENT

LEGAL DESCRIPTION:

PRESENT LAND USE DISTRICT:

PROPOSED LAND USE DISTRICT:

RESPONSE DEADLINE:

For more information, please contact Mackenzie County at 780-928-3983.

Figure 14. Land Use Bylaw Amendment Sign

2.3.4 Within seven (7) days upon completion of a public hearing associated with a **Bylaw**

amendment application, the applicant shall remove the Land Use Bylaw Amendment Application Notification Sign.



3 Subdivision and Development Authorities

- 3.1 Development Authority
- 3.1.1 The **Development Authority** is established by Bylaw pursuant to Section 624 of the **Act**.
- 3.1.2 The **Development Authority** shall exercise **development** powers and duties on behalf of the **County**.
- 3.1.3 The **Development Authority** shall be the **Development Officer** or, where the context of this **Bylaw** permits, the **Municipal Planning Commission**, the **Inter-Municipal Planning Commission** or **County Council**.
- 3.2 Development Officers
- 3.2.1 Pursuant to Section 624 of the *Act*, the *Development Officer* is hereby established by this *Bylaw* as a *Development Authority*.
- 3.2.2 The Chief Administrative Officer shall appoint the person to fill the position of **Development Officer**.
- 3.2.3 The **Development Officer** is hereby designated to be an authorized person of the **County** to exercise **development** powers on behalf of the **County**.
- 3.2.4 The **Development Officer** shall:
 - a) Receive and process all **development permit** applications;
 - b) Keep and maintain for inspection by the public during office hours, a copy of this **Bylaw**, as amended and ensure that copies are available to the public at a reasonable charge;
 - c) Keep a register of all **development permit** applications, decisions thereon and the reasons therefore;
 - d) Make decisions on all *permitted use development permit* applications;
 - e) Make decisions on all *permitted use development permit* applications involving a maximum variance of 10% and refer variance greater than 10% to the *Municipal Planning Commission* for decision; Refer all *discretionary use development permit* applications to the *Municipal Planning Commission* for decision;
 - f) Issue decisions on all *development permit* applications and state terms and conditions, as authorized by this *Bylaw* or Section 650 of the *Act*; and
 - g) Refer all development permit applications in a Direct Control District to Council unless Council has specifically delegated approval authority to the Development Authority.

3.3 Municipal Planning Commission

- 3.3.1 As a **Development Authority**, the **Municipal Planning Commission** shall issue decisions on all applications for:
 - a) discretionary uses;
 - b) Variances greater than 10%;
 - c) Permitted uses referred to it by the Development Officer, and
 - d) Lands involving a Direct Control 2 (DC2) District.
- 3.3.2 For the purpose of this section, an *Inter-Municipal Planning Commission* has the same roles and responsibilities as the *Municipal Planning Commission*.

3.4 Council

3.4.1 *Council* shall serve as the *Development Authority* for all applications in a Direct Control 1 (DC1) District.

3.5 Subdivision Authorities

- 3.5.1 The Subdivision Authority is established by Bylaw pursuant to Section 632 of the *Act*.
- 3.5.2 The Subdivision Authority shall exercise **subdivision** powers and duties on behalf of the **County**.
- 3.5.3 The Subdivision Authority shall be the, where the context of this **Bylaw** permits, the *Municipal Planning Commission*, the *Inter-Municipal Planning Commission* or *County Council*.
- 3.5.4 The Subdivision Authority may also be, where appointed by Bylaw, an external *subdivision* agency.
- 3.6 Subdivision and Development Appeal Board
- 3.6.1 The **Subdivision and Development Appeal Board** shall be established by separate Bylaw.
- 3.6.2 The Board shall carry out the duties and responsibilities pursuant to Section 628 of the **Act**, and in accordance with the bylaw that creates it.
- 3.6.3 In the case of a **Subdivision and Development Appeal Board**, Councillors may not form the majority of the board or committee hearing an appeal.
- 3.7 Inter-Municipal Subdivision and Development Appeal Board
- 3.7.1 The *Inter-Municipal Subdivision and Development Appeal Board* shall be established by a separate bylaw.

- 3.7.2 The Board shall carry out the duties and responsibilities pursuant to Section 627 of the *Act*, and in accordance with the Bylaw that creates it.
- 3.7.3 In the case of an *Inter-Municipal Subdivision and Development Appeal Board*, the Councillors from a single municipality may not form the majority of the board or committee hearing an appeal.



4 Development Permits

4.1 Need for Development Permit

4.1.1 Except as provided in Section 4.3, no person shall commence a *development* in the *County* unless a *development permit* has first been issued pursuant to this *Bylaw* and the *development* is in accordance with the terms and conditions of the *development permit*.

4.2 Fees

- 4.2.1 The fees to be charged by the *County* on all applications and other matters arising under this *Bylaw* are set forth by *Council*. *Council* may at any time revise any fee or specify a fee for any other matter arising under this *Bylaw*.
- 4.2.2 All **development permit** applications and **Bylaw** amendment applications shall be accompanied by a fee established by **Council**.
- 4.2.3 The **Development Officer** may waive or reduce the **development permit** application fee if:
 - a) The applicant is a non-profit organization and the proposed *development* is intended to promote the general welfare of residents within the *County*; or
 - b) A waiver is authorized by motion of *Council*.
- 4.2.4 A **development permit** application for a **Dugout** shall not require a fee.

4.3 When a Development Permit is Not Required

- 4.3.1 The following *developments* shall not require a *development permit*, but must otherwise comply with all other provisions of this *Bylaw*:
 - a) Minor renovations to an existing **building** provided that:
 - The building use and the number of Dwelling Units within the building or subject site does not increase; and
 - ii. Such works do not include major renovations or construction of a *deck*.
 - b) Completing a **building** and continuing the use thereof that:
 - i. Was lawfully under construction at the date of this *Bylaw* adoption;
 - ii. Will be completed, in accordance with the terms of the issued *development permit*, within 18 months from the date of this *Bylaw* adoption.
 - c) The construction or maintenance of gates, fences, walls, or other means of enclosure 1.2m (4.0ft) or less in height within any front yard and 1.8m (6.0ft) or less in any side or rear yards pursuant to Section 6.15;

- d) Satellite dishes and antennas located in:
 - i. Rural areas; and
 - ii. *Hamlet* areas provided they are less than 0.9m (3.0ft) in diameter.
- e) Stripping of topsoil for agricultural purposes, but not including the removal or stockpile of topsoil for non-agricultural purposes;
- f) Constructing or using a *temporary building* for fire prevention or suppression;
- g) Up to two (2) **Accessory Buildings**, each having a floor space not more than 19.0m² (204.5ft²) and not permanently attached to the ground. All other provisions in this **Bylaw** shall be met, such as maximum **lot coverage** and height restrictions;
- Erecting *temporary* Signs which will be removed from the premises within 30 days;
- i) Demolition / removal of a **building** having a **floor area** of less than 18.58m² (200.0ft²);
- j) In residential *land use districts*, construction of a patio, a fire pit, or an unenclosed *deck* where the structure is no more than 0.6m (2ft) above finished *grade* provided all applicable *land use district* setback requirements are met;
- k) Use of part of a residential *building* for hosting a home party for catalogue sales or for the presentation and promotion of product sales other than the vendor's residence:
- I) Trapper's **Cabins** for use with a licensed trap line;
- m) Fishing Cabins for use with a commercial fishing license;
- n) Above—ground, pre-manufactured swimming pools with a water volume less than 6.11m³ (215.8ft³); and
- Industrial Camp providing accommodations for less than 25 employees and for less than 60 days on Crown land;
- 4.3.2 If there is any doubt as to whether or not a **development permit** is required, the **Development Authority** shall require a **development permit**.
- 4.4 Non-Conforming Buildings and Uses
- 4.4.1 In accordance with Section 643 of the *Act*, if a *development permit* has been issued on or before the day on which a Land Use Bylaw or a Land Use Amendment Bylaw comes into force in a municipality and the Bylaw would make the *development* for which the permit was issued a *non-conforming building or use*, the *development permit* continues to be in effect in spite of the coming into force of the *Bylaw*.

- 4.4.2 A *non-conforming use* of land or a *building* may be continued but if that use is discontinued for a period of six (6) consecutive months or more, any future use of the land or *building* shall conform to the provisions of this *Bylaw*.
- 4.4.3 A *non-conforming use* of part of a *building* may be extended throughout the *building*, whether or not it is a *non-conforming building*, but the *building* shall not be enlarged or added to and no *structural alterations* may be made to or within it.
- 4.4.4 A *non-conforming use* of part of a parcel shall not be extended or transferred in whole or in part to any other part of the parcel and no additional *buildings* shall be constructed upon the parcel while the *non-conforming use* continues.
- 4.4.5 A *non-conforming building* may continue to be used but the *building* shall not be enlarged, added to, rebuilt or structurally altered except:
 - a. As may be necessary to make it a conforming *building*; or
 - b. As the **Development Officer** considers necessary for the routine maintenance of the **building**.
- 4.4.6 If a *non-conforming building* is damaged or destroyed to the extent of more than 75 percent of the value of the *building* above its foundation, the *building* shall not be repaired or rebuilt except in accordance with this *Bylaw*.
- 4.5 Compliance Certificates
- 4.5.1 A request for a Compliance Certificate shall include a Real Property Report provided by the applicant and prepared by a certified legal land surveyor at no cost to the *County*.
- 4.5.2 The **Development Officer** may issue a Compliance Certificate when in their opinion:
 - a) The **buildings** shown in the Real Property Report are located on the site in accordance with the setback regulations of this **Bylaw**; or
 - b) The *buildings* shown in the Real Property Report are located on the site in accordance with the setback regulations specified in any *development permit* that has been issued for the site.
- 4.5.3 The Compliance Certificate shall only address those *buildings*, or parts thereof, shown on the Real Property Report.
- 4.5.4 When a Real Property Report is older than six (6) months and no changes have been made on the property, the **Development Officer** may allow an affidavit to be submitted in conjunction with the Real Property Report for Compliance Certificate consideration.
- 4.5.5 Any Real Property Reports being one (1) year or older will not be accepted for Compliance Certificate consideration.
- 4.5.6 The **Development Officer** may refuse to issue a Compliance Certificate when:

- a) The Real Property Report does not:
 - Contain sufficient information to determine if the *buildings* as shown are in accordance with regulations of this *Bylaw* or any *development permit* issued; or
 - ii. Indicate or accurately depict all developments that are located on the lot,
- b) **Developments** on the **lot** were constructed without the required **development permits**; and
- c) There are outstanding infractions with this or any other bylaw.
- 4.5.7 The **Development Officer** shall not complete site inspections to verify the data contained within the Real Property Report or any affidavit in support of a Real Property Report.
- 4.6 Application for Development Permit
- 4.6.1 A *development permit* application shall be made to the *Development Officer* on the prescribed form and shall be signed by the applicant or their agent.
- 4.6.2 In addition to the completed application the following are required:
 - a) A legal description of the subject property;
 - b) Municipal address, if applicable;
 - c) A site plan of the proposed *development* drawn accurately and providing sufficient information to determine conformity with this *Bylaw*. Such site plans shall indicate *building* locations, access, parking areas and stalls, on-site circulation, off street loading, landscaping, *screening*, grading, or similar details of the *development* proposal. Architectural renderings and elevations may also be required where appropriate. The *Development Officer*, may at their discretion, require a Real Property Report completed by a registered surveyor;
 - d) Proof of **County** approved access:
 - e) Certificate of Title or proof of ownership of the subject property or the authorization of the landowner, at the discretion of the *Development Officer*;
 - f) A description of the proposed use;
 - g) The anticipated commencement and completion dates;
 - h) The estimated cost of the project;
 - i) An accurate sketch plan or a plot plan prepared by a registered surveyor at the discretion of the **Development Officer**, and
 - j) A floor plan, **building** elevations, and cross sections of the proposed

development.

- 4.6.3 Subject to the scale and complexity of a proposed *development*, The *Development* Officer may also require:
 - a) A site plan of the proposed **development** showing:
 - i. Existing treed and landscaped areas; and
 - ii. Trees or vegetation to be preserved and / or removed.
 - b) A site plan of the proposed *development* at a scale not less than 1:1000, including a contour interval of not more than 5.0m (16.4ft), and a document showing / describing:
 - i. Vehicular access, on-site circulation, parking and loading facilities, camping areas, and emergency routes;
 - ii. Provisions of utilities, including water and sewage facilities;
 - iii. The location and distance to property lines of all existing and proposed *buildings*;
 - iv. The provisions for landscaping, screening, and buffering; and
 - v. Any other information as required by the **Development Authority**, including but not limited to the following a:
 - a. Plan showing the proposed provisions of sewage, water, and other utilities as well as of on-street and off-street parking and loading facilities during the peak-use periods;
 - Statement of the potential impacts of the proposed development on adjacent lands, and the proposed measures designed to minimize such adverse impacts; and
 - c. A statement of measures, facilities and equipment available for fire prevention and firefighting.
 - c) Studies, with associated costs borne by the applicant, regarding:

i.	projected	l traffic	volumes;

- ii. utilities;
- iii. landscaping;
- iv. urban design;
- v. parking;

- vi. social and economic effects;
- vii. an environmental impact assessment;
- viii. an environmental audit;
- ix. slope, soil and flood plain conditions, including a geotechnical or floodplain study prepared by a qualified engineer recognized by APEGA if, in the opinion of the **Development Authority**, the site is potentially hazardous or unstable;
- x. sun and wind impact studies; or
- xi. any other information as required by the **Development Authority**.
- d) Documentation generated through Alberta Energy Regulator's (AER) online Alberta Abandoned Well Locations mapping resource that identifies the location of any abandoned wells within the subject property; and
- e) A statement of the maximum number of persons anticipated to be on the site during peak use periods.
- 4.6.4 As part of the **development permit** application for **developments adjacent** to slopes, the applicant shall be required to submit a sketch including the assessment of the slope percentage.
- 4.6.5 A **development permit** application is deemed accepted when all information needed by the **Development Authority** to render a decision has been received. In the event that the **Development Authority** considers an application as incomplete or containing insufficient information, the **Development Authority** may return the application to the applicant for further submission.
- 4.7 Decision on Development Permit Applications
- 4.7.1 In making a decision on a **development permit** application for a **permitted use**, the **Development Authority** shall:
 - a) Approve the application, with or without conditions, if the proposed *development* conforms to this *Bylaw*; or
 - b) Refuse the application if the proposed *development* does not conform to this *Bylaw*.
- 4.7.2 In making a decision on a *development permit* application for a *discretionary use*, the *Development Authority*:
 - a) May approve the application, with or without conditions, if the proposed *development* conforms to this *Bylaw*;
 - b) May refuse the application if the proposed *development* does not conform with the existing surrounding neighbourhood character; or

- c) Shall refuse the application if the proposed *development* does not conform to this *Bylaw*.
- 4.7.3 In reviewing a **development permit** application for a **discretionary use**, the **Development Authority** shall have regard to:
 - a) The circumstances and merits of the application, including but not limited to:
 - i. The impact on properties in the vicinity of such nuisance factors as smoke, airborne emissions, odours and noise;
 - ii. The impact of natural hazards such as flooding, erosion, and wildfire on the proposed *development*;
 - iii. The design, character and appearance of the proposed development and in particular whether it is compatible with and complementary to the surrounding properties; and
 - iv. The servicing requirements for the proposed *development*.
 - b) The purpose and intent of any statutory plan adopted by the **County**; and
 - c) The purpose and intent of any non-statutory plan and pertinent policy adopted by the *County*.
- 4.7.4 Notwithstanding any requirements of this *Bylaw*, the *Development Authority*, at their discretion, may establish a more stringent standard for a *discretionary use*.
- 4.7.5 A *development permit* may be issued on a TEMPORARY basis for a period specified by the *Development Authority*.
- 4.8 Validity of Development Permits
- 4.8.1 A *development permit* is valid for twelve (12) months from the date of its issuance, after which it becomes expired and void if construction has not commenced.
- 4.8.2 A **development permit** is deemed invalid if the construction is not complete within twenty- four (24) months from the date the construction has commenced in accordance with Section 4.8.1.
- 4.8.3 If the *development*, authorized by the *Development Authority*, is not commenced prior to its expiry date, the *Development Authority* may grant an extension to the approval of the *development permit*.
- 4.8.4 A *development permit* issued for a *permitted use* does not come into effect until fourteen (14) days after a notice of decision is communicated. Any *development* proceeded with by the applicant prior to the expiry of this period is done solely at the risk of the applicant.
- 4.8.5 A *development permit* issued for a *permitted use* requiring a variance or a

discretionary use does not come into effect until twenty one (21) days after a notice of decision appears in a local newspaper and provided no appeal has been received against the **development**.

4.9 Referrals

4.9.1 The **Development Officer** may refer any **development permit** application to the **Municipal Planning Commission** or **Inter-Municipal Planning Commission** for a decision, support, or advice.

4.10 Variance of Authority

- 4.10.1 The **Development Authority** may approve a variance that is no more than 25% difference for any urban **land use district** and 50% difference for any rural **land use district** from the requirements of setback, **development** area, **floor area**, or **height** as stipulated in this **Bylaw**.
- 4.10.2 The **Development Authority** may approve a variance of up to 40% for the Urban Fringe 'UF' District.
- 4.10.3 A variance may only be granted if, in the opinion of the **Development Authority** the subject site:
 - a) Conforms to the use prescribed in this Bylaw;
 - b) Does not unduly interfere with the amenities of the neighbourhood;
 - c) Does not materially interfere with or affect the use, enjoyment or value of neighbouring parcels of land, and the proposed *development* conforms with the use prescribed for that in this *Bylaw*; and / or
 - d) Has irregular *lot lines* or shape which creates difficulties in positioning a structure within the required setbacks, in which case the *Development Authority* may permit the *development* and vary the setback or average the setbacks, such that the proposed variance would not result in a contravention of the above conditions and would not result in a *development* that will restrict:
 - i. Access for emergency response; and
 - ii. The safe passage for pedestrians and vehicles on adjoining sidewalks and roadways.
 - e) Notwithstanding Subsection (c), the **Development Authority** may refuse a **development permit** for a use or **development** that is not listed as a **permitted use** or **discretionary use**.

4.11 Development Permit Conditions

4.11.1 The **Development Authority**, may issue a **development permit** set out in Section 650 of the **Act** requiring that the applicant enter into a Development Agreement with

any or all the following conditions to:

- a) Construct or pay for the construction of a *road* required to give access to the *development*;
- b) Construct or pay for the construction of;
 - i. A pedestrian walkway system to serve the *development*, or
 - ii. Pedestrian walkways to connect the *development* with a pedestrian walkway system that serves or is proposed to serve *adjacent development*.
- c) Install or pay for the installation of public utilities, other than telecommunications systems or works, that are necessary to serve the *development*;
- d) Construct or pay for the construction of;
 - i. Off-street or other parking facilities; and
 - ii. Loading and unloading facilities.
- e) Pay an off-site levy or redevelopment levy;
- f) Provide security to ensure that the terms of the agreement under this section are carried out.
- 4.11.2 The **County** may register a caveat in respect of a Development Agreement, made under this section, for land subject to **development**. The Development Agreement will be discharged when all conditions contained therein have been fulfilled to the satisfaction of the **Development Authority**.
- 4.11.3 Subject to this *Bylaw*, any statutory plan and the *Act*, the *Development Authority* may attach whatever conditions they consider appropriate to a *development permit* for either a *discretionary use* or *permitted use*, including but not limited to the following:
 - a) Landscaping requirements;
 - b) Noise attenuation;
 - c) Special parking provisions;
 - d) Location, appearance, and character of a **building**;
 - e) Grading of a site to protect *adjacent* properties;
 - f) Ensuring the proposed development is compatible with the surrounding land uses; and
 - g) Repair, reinstate, or pay for the repair or reinstatement to original condition of, any street furniture, curbing, sidewalk, boulevard, tree or other landscaping features,

that may be damaged or otherwise affected by the *development*;

- 4.11.4 No *development*, except for yard site preparation, shall be permitted on any property until the *County* has approved an access to the property from a *road*.
- 4.12 Permit Approval and Notifications
- 4.12.1 All approvals on *development permits*, as pursuant to Section 640 of the *Act*, shall be in writing and mailed by the *Development Authority* to the applicant.
- 4.12.2 All refusals on *development permits* shall be in writing and sent via registered mail by the *Development Authority* to the applicant.
- 4.12.3 When the **Development Authority** refuses an application for a **development permit**, or refuses to grant an extension to the approval of a **development permit**, the reasons for such refusal shall be contained in the decision.
- 4.12.4 Notwithstanding any other provision of this *Bylaw*, the granting of a *development permit* shall:
 - a) Indicate that the *development* to which the *development permit* relates is authorized in accordance with the provisions of this *Bylaw*, and shall not relieve or excuse any person from complying with this or any other bylaws or regulations that affect the proposed *development*; and
 - b) Not deprive the **Development Authority's** right of refusing the issuance of a permit or approval that may be required by this or other bylaws, regarding other **development** on the same property.
- 4.12.5 Notwithstanding anything contained herein to the contrary, the granting of a *development permit* shall be without prejudice to the *Development Authority's* rights to refuse or approve any other permit as may be required with respect to this or any other bylaw regarding other *development* on the same property.
- 4.12.6 When a *development permit* has been approved for a *permitted use* involving a variance, the *Development Authority* may mail a notice immediately to all *adjacent* landowners when it is deemed that amenities, use or enjoyment of *adjacent* lands may be affected.
- 4.12.7 When a **development permit** has been approved for a **discretionary use**, the **Development Authority**:
 - Shall immediately publish a notice in a newspaper circulating in the *County* stating the location of the property for which the application has been made and the use approved;
 - b) May mail a notice immediately to all *adjacent* landowners when it is deemed that amenities, use or enjoyment of *adjacent* lands may be affected;

4.13 Resubmission Interval

4.13.1 In the case where an application for a *development permit* has been refused pursuant to this *Bylaw*, by the *Subdivision and Development Appeal Board* or the *Inter-Municipal Subdivision and Development Appeal Board* or the Land and Property Rights Tribunal or the Alberta Court of Appeal, the submission of another application for a *development permit* on the same property and for the same or similar use of the land by the same or any other applicant may not be accepted by the *Development Officer* for at least six months after the date of the previous refusal.

4.14 Deemed Refusal

4.14.1 An application for a *development permit* may be deemed to have been refused if no decision is made by the *Development Authority* within forty (40) days, from the date of receipt of the completed application, unless the applicant has agreed to extend the forty (40) day period.

4.15 Subdivision and Development Permit Appeals

- 4.15.1 The applicant for a **development permit** may appeal to the **Subdivision and Development Appeal Board** or an **Inter-Municipal Subdivision and Development Appeal Board** if the **Development Authority**:
 - a) Refuses or fails to make a decision on a *development permit* within forty (40) days of receipt of a completed application; or
 - b) Issues a *development permit* subject to conditions.
- 4.15.2 In addition to the applicant, any person affected by a **development permit** or the decision on it, may appeal to the **Subdivision and Development Appeal Board** or **Inter-Municipal Subdivision and Development Appeal Board**.
- 4.15.3 Notwithstanding Sections 4.15.1 and 4.15.2, no appeal lies in respect of the issuance of a *development permit* for a *permitted use* unless the provisions of this *Bylaw* are relaxed, varied, or misinterpreted.
- 4.15.4 A *development* appeal to a *Subdivision and Development Appeal Board* or *Inter-Municipal Subdivision and Development Appeal Board* is to be commenced by filing a notice of the appeal, containing reasons, to the Clerk of the *Subdivision and Development Appeal Board* or *Subdivision and Development Appeal Board* within twenty one (21) days in the case of an appeal by:
 - a) The applicant after:
 - i. The date the applicant is notified of the decision; or
 - ii. If no decision is made on the **development permit** application within forty (40) days of the application being made or the date that period of any extension of it expires.

- b) A person affected, after the date on which the **County** publishes notice of the **development permit** decision in a newspaper circulating in the **County**.
- 4.15.5 The **Subdivision and Development Appeal Board** or **Inter-Municipal Subdivision and Development Appeal Board** must hold a public hearing within thirty (30) days after receipt of a notice of appeal.
- 4.15.6 Where an appeal is lodged against a *development*, the *development permit* that has been granted shall not come into effect until the *Subdivision and Development*Appeal Board or Inter-Municipal Subdivision and Development Appeal Board has rendered a decision.
- 4.15.7 There is no appeal to the **Subdivision and Development Appeal Board** or **Inter- Municipal Subdivision and Development Appeal Board** in the case of a **Council**decision on a **development permit** application in a Direct Control District.

5 Enforcement

5.1 Contravention and Stop Orders

- 5.1.1 The **Development Authority** may act under Subsection 5.1.2 pursuant to Section 645 of the Act, if a **Development Authority** finds that a development, land use, or use of a **building** is not in accordance with:
 - a) The Act or the regulations;
 - b) A *development permit* or *subdivision* approval; or
 - c) This *Bylaw*.
- 5.1.2 If Subsection 5.1.1 applies, the **Development Authority** may, by notice in writing, order the REGISTERED OWNER, the person in possession of the land or **buildings**, or the person responsible for the contravention, or any or all of them to:
 - a) Stop the development or use of the land or **buildings** in whole or in part as directed by the notice;
 - b) Demolish, remove or replace the development; or
 - c) Take such other measures as are specified in the notice so that the development or use of the land or *buildings* is in accordance with the Part 17 of the Act, the regulations, a *development permit*, *subdivision* approval, or this *Bylaw*, as the case may be.
- 5.1.3 Pursuant to Section 646 of the Act, if a person fails or refuses to comply with an order directed to the person under Section 645 or an order of an SDAB under Section 687, the municipality may, in accordance with Section 542, enter on the land or **building** and take any action necessary to carry out the order.
- 5.1.4 A municipality may register a caveat under the *Land Titles Act* in respect of an order referred to in Subsection 5.1.2 against the certificate of title for the land that is the subject of the order.
- 5.1.5 If a municipality registers a caveat under Subsection 5.1.4, the municipality must discharge the caveat when the order has been complied with.
- 5.1.6 Costs and expenses incurred in carrying out the order may be placed on the tax roll for the subject property and shall be collected in the same manner as property taxes.
- 5.1.7 Where a notice is issued under Subsection 5.1.2, the notice may state the following and any other information considered necessary by the **Development Authority**:
 - a) An explanation of the contravention, and a statement indicating under which provisions of this *Bylaw* or the Act the order is being carried out;
 - b) The alternatives and processes which the person responsible for the contravention may pursue in order to correct the contravention;

- c) A time frame in which the contravention must be corrected prior to Mackenzie *County* pursuing further action; and
- d) Advise the person of their right to appeal the notice to the **Subdivision and Development Appeal Board**.
- 5.1.8 A person who receives a notice referred to in Subsection 5.1.2 may appeal to the SDAB in accordance with Section 685 of the Act.

5.2 Prohibitions

- 5.2.1 No person shall contravene or permit a contravention of this *Bylaw*. No person shall commence or undertake a development, use, or SIGN that is not permitted by this *Bylaw*.
- 5.2.2 No person shall contravene a condition of a permit issued under this *Bylaw*.
- 5.2.3 No person shall authorize or do any development that is at variance with the description, specifications or plans that were the basis for the issuance of a *development permit*. No person shall modify any description, specifications, or plans that were the basis for the issuance of any permit by a *Development Officer*.

5.3 Non-Compliance

- 5.3.1 If, after a **development permit** has been issued, the **Development Authority** becomes aware that:
 - a) The application for the development contains a misrepresentation;
 - b) Facts concerning the application or the development were not disclosed which should have been disclosed at the time the application was considered;
 - c) The *development permit* was issued in error;
 - d) The application was withdrawn by way of written notice from the applicant; or
 - e) If the condition(s) imposed in the *development permit* have not been complied with:
 - The **Development Authority** may cancel, suspend, or modify as considered appropriate, the **development permit** by notice, in writing, to the holder of the permit.
- 5.3.2 A person whose **development permit** is cancelled, suspended or modified under this Subsection may appeal to the SDAB in accordance with Section 4.15 within twenty one (21) days of notice of such action.

5.4 Warning Notice

5.4.1 A Designated Officer may issue a warning notice outlining the nature of the violation, corrective measures that may be taken, and the deadline for corrective measures.

5.5 Right of Entry

- 5.5.1 Where the **Development Authority** finds that a development or use of land or **buildings** is not in accordance with:
 - a) Part 17 of the Act, regulations thereto, and / or the Land Use Bylaw; or
 - b) A development permit,

The **Development Authority** may take such action as specified in Sections 542 and 543 of the **Act**.

5.6 Offenses and Penalties

- 5.6.1 Any person who contravenes or does not comply with any provision of this *Bylaw*, or a *development permit* or *subdivision* approval, or a condition of a permit or approval, an order, notice or direction given under this *Bylaw*, or a decision of the SDAB is guilty of an offense and is liable upon conviction.
- 5.6.2 Penalties for offences shall be in accordance with the **County's** Fee Schedule Bylaw.

6 General Regulations

6.1 Applicability of General Regulations

6.1.1 The general *development* regulations of this Section apply in all *land use districts*. In the event of a conflict the regulations in Section 6 shall take precedence.

6.2 Drainage

- 6.2.1 All surface drainage and run-off of any development shall have a positive surface drainage that does not adversely affect the neighbouring properties.
- 6.2.2 All roof drainage from a *building* shall be directed onto the parcel upon which the *building* is situated to the satisfaction of the *Development Authority*.
- 6.2.3 Any doors, windows and other openings to any **development** shall be at the same or greater elevation as the downstream **road** centerline elevation to avoid overland flood damage, water seepage and other water related damage.

6.3 Accessory Building

- 6.3.1 No **Accessory Building** or any portion thereof shall be erected or placed within a front yard in a residential *land use district*.
- 6.3.2 No **Accessory Building** or any portion thereof shall be erected or placed within a front yard in a non-residential *land use district* unless otherwise approved by the **Development Authority**.
- 6.3.3 An **Accessory Building** in a *hamlet* residential *land use district* shall be no more than 4.6m (15.0ft) in height.
- 6.3.4 When a **building** is attached to the **principal building** on a site by a roof, an open or enclosed structure, a floor, or a foundation; it is to be considered a part of the **principal building** and not an **Accessory Building**.
- 6.3.5 An Accessory Building erected on a site shall not be used as a Dwelling Unit.
- 6.3.6 The combined area of all **Accessory Buildings** on a *lot* in a *hamlet* residential *land* use district shall not exceed fifty percent (50%) of the total area of the *principal* building.
- 6.3.7 The combined area of all **Accessory Buildings** on a *lot* in a commercial or industrial *land use district* shall not exceed the total area of the *principal building*.
- 6.3.8 Subject to the provisions of other Sections of this *Bylaw*, the *Development Authority* may regulate the maximum size of an *Accessory Building* on a site for *development* where a *development permit* is required based on size of *yard*, size of *principal building* on the site, aesthetics and other reasons deemed necessary by the *Development Authority*.

6.4 Animals

- 6.4.1 No person shall keep, or permit to be kept, in any part of the hamlet of La Crete or the hamlet of Fort Vermilion with the exception of lands within the Urban Fringe (UF) *land use district*:
 - a) Livestock, with the exception of dogs, cats, and such other usual domestic pets as are kept, providing that these pets are kept under the condition that they do not act as a nuisance or reduce the amenities of the area; and
 - b) any pets or domestic animals on a commercial basis, except for an approved pet store or **Kennel**.
- 6.4.2 In any rural Country Residential and Urban Fringe *land use district* in which *livestock* is allowed, the following shall apply:
 - a) **Livestock** shall be limited to no more than one (1) animal unit per 0.40 ha (1 acre) or part thereof, to a maximum of three (3) animal units as defined in the following table:

Type of Livestock	Number of Animals Equivalent to One
	Animal Unit
Cow (Plus calf under 6 months)	1
Horses and Other Equine Animals	1
Sheep/Goats	2
Pigs	2
Fowl	12

- b) **Livestock** consisting of up to three (3) hens shall be exempt from contributing to an animal unit count.
- c) Adequate fencing and/or buffering shall be constructed to the satisfaction of the **Development Authority** to ensure the on-site confinement of **livestock** and to reduce the impact of noise, odour or visual presence on surrounding properties.
- d) Adequate measures, if required by Alberta Agriculture, Food and Rural Development and/or the local Health Authority, for the disposal of animal wastes shall be provided to the satisfaction of the **Development Authority**.
- 6.4.3 In all Residential *land use districts*, up to three (3) hens shall be allowed per property.
- 6.4.4 In Zama City, *livestock* is allowed and following shall apply:
 - a) **Livestock** shall be limited to no more than one (1) animal unit per 0.40 ha (1 acre) as defined in the following table:

Type of Livestock	Number of Animals Equivalent to One
	Animal Unit

Cow (Plus calf under 6 months)	1
Horses and Other Equine Animals	1
Sheep/Goats	2
Pigs (includes gilts suckling)	2
Fowl	12
Elk (Plus calf under 6 months)	1
Llama/Alpaca	2
Ostrich/Emu	2
Rabbits	15

- b) **Livestock** consisting of up to three (3) hens shall be exempt from contributing to an animal unit count.
- c) Adequate fencing and/or buffering shall be constructed to the satisfaction of the Development Authority to ensure the on-site confinement of livestock and to reduce the impact of noise, odour or visual presence on surrounding properties.
- d) Adequate measures, if required by Alberta Agriculture, Food and Rural Development and/or the local Health Authority, for the disposal of animal wastes shall be provided to the satisfaction of the **Development Authority**.
- 6.4.5 Please refer to 6.43 for residents living on NW 29-106-15-W5M

6.5 Building Demolition or Removal

- 6.5.1 When a **development permit** is to be approved for the demolition or removal of a **building**, the **Development Officer** or the **Municipal Planning Commission** may require the applicant to provide a cash deposit or irrevocable letter of credit in such amount to cover costs of reclamation and damage to any **Public Utility**.
- 6.5.2 A person responsible for **building demolition** or removal shall at their own expense:
 - Protect any wall, sidewalk or roadway liable to be affected by such demolition to ensure pre demolition conditions of such are sustained;
 - b) Ensure that adequate measures are taken by way of fencing and *screening* to ensure public safety;
 - c) Remove all demolition debris from the subject site and leave the subject site in a graded condition upon demolition completion;
 - d) Ensure Measures are taken to ensure that the demolition is done in a safe and efficient manner in order to minimize disturbance and nuisances (dust, noise, debris, traffic, etc.) as a result of the demolition;
- 6.5.3 A **development permit** for **building demolition** or removal shall provide details relating to:
 - a) Timelines for demolition and site restoration completion;

- b) Recent colour photographs showing all sides of the **building** to be demolished;
- c) A statement on the subject **building** age, size and structural condition;
- d) Salvage operation and stockpiling of **building demolition** material and fill from excavation; and
- e) Site restoration and land reclamation upon *building demolition* (filling, grading, landscaping, etc.).

6.6 Building – Height, Design, Character and Appearance

- 6.6.1 Subject to the provisions of other sections of this *Bylaw*, the *Development Authority* may regulate the height of *buildings* on a site for a *development* where a *development permit* is required based on firefighting capabilities, aesthetics, and / or other reasons deemed necessary by the *Development Authority*.
- 6.6.2 The architecture, construction materials, character and appearance of any **building**, structure or **Sign** proposed to be erected or located in any district must be acceptable to the **Development Authority**, having due regard to the amenities, natural features of the site and the character of existing development in the district, as well as to its effect on development in **adjacent** districts.
- 6.6.3 All mechanical equipment shall be screened from view or incorporated into the roof envelope.
- 6.6.4 All street sides of corner lots and those backing onto parkland, green spaces or major **roads** shall be finished in an aesthetically pleasing manner to the satisfaction of the **Development Authority**.
- 6.6.5 The finish and appearance of all the **buildings** on a property, including accessory **buildings**, should complement the other structures and natural features on the same **lot**.
- 6.6.6 The development of properties *adjacent* to residential uses must address potential land use conflicts through *building* orientation, landscaped buffers, lighting design, architectural treatments and operational requirements, to the satisfaction of the *Development Authority*.
- 6.6.7 A property developed with multiple commercial *buildings* must be designed as a comprehensive development, considering the relation between the appearance and operational characteristics of the different *buildings* and their individual uses.
- 6.6.8 All outdoor storage and parking for commercial or industrial purposes shall be **screened** to the satisfaction of the **Development Authority**.

6.7 Building – Placement

6.7.1 Unless otherwise provided for by this **Bylaw**, all **buildings** erected or placed on a site

shall meet the minimum yard requirements of the applicable *land use district*, with the exception of:

- a) In the case of a **Dwelling Duplex** or **Dwelling Row**, no side yard is required if each **Dwelling Unit** is located on a separate *lot* and the common wall follows a *property line*;
- b) Where the **Dwelling Units** of a **Dwelling Row** are to be contained in separate parcels or titles, no side yards shall be required on either side in the case of an internal **Dwelling Unit** and no side yard shall be required on the interior side of the end **Dwelling Unit**; and
- c) Where the end of a **Dwelling Row** has no doors, windows or other openings, the side yard shall be at the discretion of the **Development Authority**.

6.8 Businesses – Drive-Through

- A drive-through business shall not be located on sites where, in the opinion of the **Development Authority**, the drive-through business would create unsafe vehicle circulation or access or egress from the site.
- 6.8.2 All parts of a site to which vehicles may have access shall be hard surfaced and drained to the satisfaction of the **Development Authority** to provide a durable dust-free surface.
- 6.8.3 No curb cut providing vehicle access onto the subject site shall:
 - a) Be within 6.0m (19.7ft) from the nearest corner of an intersection of two *roads*;
 - b) Have a width greater than 10.7m (35.1ft);
 - c) Be located closer than 6.0m (19.7ft) from an *adjacent* curb cut on the same side of a site and measured along the *lot line*.
- 6.8.4 A minimum of ten percent (10%) of the site area of a drive-through business shall be landscaped to the satisfaction of the *Development Authority*.
- 6.8.5 Where a drive-through business is located **abutting** to a residential district, **screening** shall be provided to the satisfaction of the **Development Authority**.
- 6.8.6 The minimum required front landscaped yard shall be 3.0m (9.8ft), or such greater distance as prescribed within the applicable district within which the development is located.
- 6.8.7 A minimum of two (2) queuing spaces shall be provided for each drive-in window to the following standards:
 - a) Minimum length of 6.5m (21.3ft) and width of 3.0m (9.8ft);
 - b) Provide sufficient space for turning and maneuvering and not interfere with

parking or access on the site.

- 6.8.8 A drive through facility providing automotive servicing, such as quick lube, or similar facilities, shall provide sufficient vehicle stacking on the site for a minimum of five (5) passenger vehicles or three (3) large trucks. This requirement is in addition to the parking standards as outlined in Section 8.
- 6.8.9 The on-site layout of vehicle circulation patterns shall be to the satisfaction of the **Development Authority**.
- 6.8.10 Any lighting proposed to illuminate the site shall be located and arranged so that all direct rays of light are directed upon the site only and not on any **abutting** residential use.
- 6.8.11 A sufficient number of catch basins to drain the site shall be provided, to the satisfaction of the *Development Authority*.
- 6.8.12 Where the customer normally remains in the vehicle for service, the minimum site size shall be 930.0m² (10,010.4ft²), and the minimum *building* area shall be 37.0m² (398.3ft²).
- 6.8.13 The owner, tenant, operator, or person in charge of a drive-in business shall, at all times:
 - a) Maintain the site and the **buildings**, structures, and improvements thereon in a clean, neat, tidy, and attractive condition, free from all rubbish and debris;
 - b) Be responsible for the proper, safe, and orderly operation of the business and of motor vehicles using the site, and without restricting the generality of the foregoing, shall ensure:
 - That operators of motor vehicles do not obstruct the sidewalks and boulevards abutting or adjacent to the site; and
 - ii. That operators of motor vehicles enter and leave the site only at the entrances and exits provided for such purposes.

6.9 Confined Feeding Operations

- 6.9.1 Confined Feeding Operations (CFOs) are regulated by the Natural Resource Conservation Board (NRCB), as appointed within the *Agricultural Operation Practices Act (AOPA)*, in accordance with provincial regulations and are exempt from municipal control under this *Bylaw*.
- 6.9.2 Notwithstanding the above-mentioned, development of a CFO shall be consistent with the land use provisions of the *County's* Municipal Development Plan.
- 6.9.3 Notwithstanding any other provision of this *Bylaw* that requires a minimum setback, the Minimum Distance Separation between a proposed *Dwelling Unit* and a CFO, as determined by the NRCB, shall be the required distance of separation between a

- proposed CFO and an existing **Dwelling Unit**.
- 6.9.4 Where more than one (1) minimum setback distance is applicable under this *Bylaw*, the greater distance shall prevail.
- 6.9.5 In all *land use districts*, where multi-parcel residential development is allowed, it shall be a *discretionary use* if it is within the Minimum Distance Separation for a CFO, as determined by the NRCB.
- 6.9.6 Applications for a *development permit* for a new residential use within a *country residential* district for which the proposed use does not comply with the Minimum Distance Separation from an existing CFO, as determined by the NRCB, may be approved as a *discretionary use*. If approved, the *development permit* may include as a condition of approval a restrictive covenant, which outlines the risk of a CFO in the area and may require additional buffering or vegetative *screening* on the part of the applicant in order to minimize adverse impacts from nearby CFO uses.

6.10 Sight Triangle

6.10.1 Within a *sight triangle* on a corner *lot*, no person shall place or maintain a fence, wall, tree, hedge, **Sign** or other structure/object with a height greater than 1.2m (4.0ft) if such structure/object, as shown in Figure 7, in the opinion of the *Development Authority*, would interfere with traffic safety.

6.11 Dangerous Goods

- 6.11.1 Any *development* that includes dangerous goods shall be considered a *discretionary use*.
- 6.11.2 The storage of dangerous goods shall be prohibited in all residential *land use districts*, and within 100.0m (328.1ft) of an institutional, recreational or residential *land use district*. This includes the temporary (overnight) storage of dangerous goods on mobile equipment, such as 'Sealed Sour Units'.

6.12 Dugouts

- 6.12.1 Unless a **Dugout** is exempted by Section 4.3 from the requirement for a **development permit**, an applicant shall submit plans and specifications in accordance with Section 4.6.
- 6.12.2 **Dugouts** within all *land use districts* shall:
 - a) Not be located within 41.1m (135.0ft) of any public *road*, or as approved by the *Development Authority*; and
 - b) Meet the minimum setback requirements of the applicable *land use district*.
- 6.12.3 **Development permit** applications for **Dugouts** within all **land use districts**, excluding Agricultural (A) and Forestry (F) Districts, shall:

- a) Specify where the soil from the excavation is to be stored or relocated to;
- b) Provide fencing around the proposed **Dugout** to the following requirements:
 - Minimum height of 1.2m (3.9ft) measured from the outside or non-Dugout side grade;
 - ii. Constructed of a material and design so as to limit ease of passage through or over the fence; and
 - iii. Gates with self-latching devices to prevent access to the water by unauthorized persons.
- c) At the discretion of the **Development Authority**, provide a berm around the proposed **Dugout** to the satisfaction of the **Development Authority** as an alternative to providing fencing; and
- d) Not contain proposed plantings of deciduous trees within 50.0m (164.0ft) or shrubs / coniferous trees within 20.0m (65.6ft) of the proposed **Dugout**.

6.13 Dwelling Units per Parcel

- 6.13.1 No person shall construct, locate or cause to be constructed more than one **Dwelling Unit** on a **lot** within a **hamlet** unless provided for in this **Bylaw**.
- 6.13.2 Notwithstanding Subsection 6.13.1, a second or additional **Dwelling Unit** on a *parcel* may be permitted if such **Dwelling Unit** is:
 - a) Contained in a *building* designed for, or divided into, two or more **Dwelling** Units and is located in a *land use district* which permits multiple units;
 - b) A **Manufactured Home** forming part of a **Manufactured Home Community** for which a **development permit** has been issued;
 - c) A **building** as defined in the Condominium Property Act that is the subject of an approved condominium plan registered in the Land Titles Office;
 - d) A Garden Suite or Secondary Suite.

6.14 Easements/Rights-of ways

- 6.14.1 Without a written consent given by the easement / right-of-way owner (or that whose utility line is found in the easement / right-of-way), the *Development Authority* may not issue a permit for *development* (except for the erection of a fence or construction of an access) that encroaches into or over a utility easement / right-or-way, even if the proposed *development* conforms to the provisions of this *Bylaw*.
- 6.14.2 Subject to the conditions of a utility easement, no permanent structure other than a fence shall be constructed or placed on that utility easement unless:

- a) In the opinion of the *Development Authority* the said structure does not restrict access to the utility easement for the purpose of installation and maintenance of the utility; and
- b) Written consent has been obtained from the person for whose use the easement has been granted.

6.15 Fences

- 6.15.1 In a *hamlet*, no fence within the *yard front* setback shall exceed 1.2m (3.9ft) in height, as shown in Figure 15, with exception as approved by the *Development Authority*.
- 6.15.2 In a *hamlet*, no fence within a *yard side* or *yard rear* shall exceed 1.8m (5.9ft) in height, as shown in Figure 15, with exception as approved by the *Development Authority*.

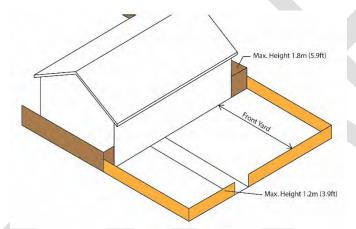


Figure 15. Fence Height

- 6.15.3 No fence on a corner lot within a *sight triangle* shall exceed 1.2m (3.9ft) in height, with exception as approved by the *Development Authority*.
- 6.15.4 In a *hamlet*, no person shall maintain or permit to be maintained a fence comprised of barbed or tension wire.

6.16 Flood Prone Lands (Flood Hazard Area and Pluvial Flooding)

- 6.16.1 **Development** on land which may be subject to flooding or within an identified **flood hazard area** is prohibited unless a site specific assessment (to identify 1:100 Year Flood plain level) is conducted to determine the exact flood risk and flood mitigation measures are determined.
- 6.16.2 **Development** on lands which have been identified within a as **flood hazard area** and

designated as a two-zone (*floodway*/*flood fringe* as shown in Figure 16) flood area, shall be restricted to the following land uses:

- a) In *floodway* areas, new *development* shall not be allowed except for the following:
 - i. Non-obstructing agricultural uses;
 - ii. Recreational uses;
 - iii. Flood control measures; and
 - iv. Public works facilities.
- b) In flood fringe areas, new development shall not be allowed except for otherwise approved land uses which comply with all applicable flood-proofing measures as are required by the Development Authority and/or Canada Mortgage and Housing Corporation. Figure 16. Flood Hazard Area
- 6.16.3 Notwithstanding Subsection 6.16.2b, and at the discretion of the **Development Authority**, infill **development** may be allowed on lands within the 1:100 year **flood fringe** area depending on confirmation from a water resource engineer, or other

 professional engineer registered in the Province of Alberta, that the lands are suitable
 for the proposed use.
- 6.16.4 Any *development permit* issued for *development* within the 1:100 year *flood fringe* shall have, as a condition of approval, a restrictive covenant registered against the title of the subject property related to the approved *development*.
- 6.16.5 **Development permit** applications for lands which are determined to be low lying, or those which may be subject to seasonal flooding or that are caused by heavy rainfall, may be refused by the **Development Authority**.
- 6.16.6 In addition to Section 4.11, the **Development Authority** may provide additional conditions of approval to any **development permit** for any location that the **Development Authority** deems to be at risk of **pluvial flooding**, including but not limited to:
 - All basement or below *grade developments* shall have an operational sump pump;
 - b) No basement or below *grade development*,
 - c) **Building development** only being allowed above **grade** at an elevation determined by the **Development Authority**; and
 - d) No site work or grading shall take place on the site that will alter existing drainage patterns or contribute to the flooding or inundation of *adjacent* properties.

6.16.7 When an applicant wishes to develop on a lot determined to be low lying or deemed to be at risk of *pluvial flooding* the *Development Authority* may approve the application if certain flood mitigation measures are proposed by the applicant and deemed acceptable by the *Development Authority*.

6.17 Private Garages

- 6.17.1 A property may have two **Private Garages**, one attached and one detached at the discretion of the **Development Authority**.
- 6.17.2 No **Private Garage** shall be located with the vehicle entrance doors facing the public utility lot and/or *lane*.
- 6.17.3 A **Private Garage** shall:
 - a) Be located no closer to a front property line than the associated dwelling; and
 - b) Have a maximum vehicle entrance door height of 4.6m (15.1ft).

6.17.4 An attached **Private Garage**:

- May be required, at the discretion of the *Development Authority*, to be positioned in order to reflect the placement of a *Private Garage* on an *adjacent* property; and
- b) Shall not have a combined area, with **Accessory Buildings** on a property, that exceeds 85.0m² (914.9ft²) or 80% of the associated dwelling *floor area* whichever is greater.
- 6.17.5 A detached **Private Garage** shall not:
 - a) Be located within any *yard front setback* requirement of the applicable district;
 - b) Be located within 1.5m (4.9ft) of any side *property line*;
 - c) Exceed 100.0m² (1076.4ft²) in area;
 - d) Exceed one storey in height unless to provide for a **Secondary Suite** on the second storey.
- 6.17.6 A detached **Private Garage** shall be accessory to a principal dwelling within a **hamlet** residential **land use district**.
- 6.18 Garden Suites and Secondary Suites
- 6.18.1 A Garden Suite and Secondary Suite shall:
 - a) Be limited to one per *lot*/residence; and

- b) Not be allowed on the same *lot* together.
- 6.18.2 Within *hamlet* boundaries, a **Garden Suite** shall be designed to reasonably complement the existing primary dwelling on the site through design aspects relating to:
 - a) Roof pitch; and
 - b) Exterior finishing with similar design, colour and material.

6.18.3 A **Garden Suite** shall:

- a) Have an appearance and quality of finishing materials that reflect the fact that it is a **Dwelling Unit**;
- b) Not have a *floor area* greater than 45m² (484ft²);
- c) Be located no more than 100.0m (328.1ft) from the primary dwelling; and
- d) Not have a height greater than the principal dwelling.
- 6.18.4 A **Garden Suite** may be attached to or be developed above a detached **Private Garage**.
- 6.18.5 A **Garden Suite** is permitted to have a second level as long as the total *floor area* remains within the 45m² (484ft²) limit.
- 6.18.6 A **Secondary Suite** shall have direct access to the exterior of the *building*.
- 6.19 Home Based Businesses
- 6.19.1 A **Home Based Business** requires a **refused** and an active business license.
- 6.19.2 A **Home Based Business** shall be limited to those uses which do not interfere with the rights of other residents to quiet enjoyment of a residential neighbourhood. At all times, the privacy of the *adjacent* dwellings shall be preserved and shall not unduly offend the surrounding residents by way of, but not limited to: excessive lighting, noise, traffic, congestion, late visitations by clients.
- 6.19.3 All permits for a **Home Based Business** shall be subject to the condition that the permit may be revoked at any time, if, in the opinion of the **Development Authority**, the use is or has become detrimental or otherwise incompatible with the amenities of the neighbourhood.
- 6.19.4 Permits for a **Home Based Business** will expire upon the expiration, cancellation or revocation of a business license. The *development permit* shall become null and void if a *County* business license is not maintained in good standing.

- 6.19.5 Signage for a **Home Based Business** shall be limited to one (1) **Sign** not exceeding 1.1m² (12ft²) in area. Signage must conform to all other provisions of the **Sign** regulation contained in Section 9 of this **Bylaw**.
- 6.19.6 A **Home Based Business** shall not include exterior storage.
- 6.19.7 A **Home Based Business** shall be operated by the resident of the principal dwelling and may include one non-resident employee.
- 6.19.8 A **Home Based Business Medium** shall meet all the following criteria:
 - a) Not occupy more than thirty percent (30%) of the gross *floor area* of the principal dwelling, but may be located fully or partially in **Accessory Buildings**;
 - b) Clients and customers of a **Home Based Business Medium** shall be permitted to visit the premises between the hours of 8:00am 8:00pm, or as established by the discretion of the **Development Authority**; and
 - c) The property of a **Home Based Business Medium** shall have no more than two (2) vehicles, used in conjunction with a **Home Based Business Medium**, parked and maintained on site. No vehicle, used in conjunction with a **Home Based Business Medium**, shall have a gross vehicle weight greater than 22,600.0kg (49,824.5lbs).
- 6.19.9 Permits for a **Home Based Business Medium** may be renewed upon the issued permit expiration date if, in the opinion of the **Development Authority**, the use remains to not be detrimental or incompatible with the surrounding neighbourhood.
- 6.19.10 A **Home Based Business Minor** shall not be the primary use of the residential **building** and shall not:
 - Change the appearance of the residential building or its Accessory Building, unless approved by the Development Authority;
 - b) Require alterations to the **building** unless the alterations are approved by the **Development Authority**;
 - c) Occupy more than 50% of the total *floor area* of the *principal building*; and
 - d) Involve client and customer visits outside the hours of 8:00am 6:00pm.
- 6.19.11 A **Home Based Business Minor** is subject to all parking requirements and restrictions described in this **Bylaw** in Section 8.
- 6.20 Illumination
- 6.20.1 Illumination from commercial or industrial uses shall be shielded away from residential *land use districts* and streets.
- 6.20.2 Outdoor lighting on a site shall be located and designed so as to not interfere with the

- use and enjoyment of neighbouring properties, or with the safe and effective use of public roadways.
- 6.20.3 The maximum permitted height for a freestanding light pole is 9.0m (29.5ft) above **building grade** unless otherwise determined by the **Development Authority** who shall have regard for the scale and character of **adjacent** development and any matters of aesthetics or public safety considered to be relevant.

6.21 Industrial Camps

- 6.21.1 Unless exempt from requiring a **development permit**, as outlined in Subsection 4.3.10 a specialized fee shall be required for the construction of an **Industrial Camp** providing accommodations for 25 or more employees.
- 6.21.2 When reviewing an application under this section, the **Development Authority** shall consider the following:
 - a) The location, type, and purpose of the **Industrial Camp**;
 - b) Access to the **Industrial Camp**;
 - c) The provision of services to the **Industrial Camp**; and / or
 - d) adjacent land uses.
- 6.21.3 The minimum setbacks shall be provided in accordance with the applicable *land use district*.
- 6.21.4 If an **Industrial Camp** development permit is temporary and the **Industrial Camp** needs to remain on location past the expiry date, a time extension may be applied for at the **County**.
- 6.21.5 All **Industrial Camp** located on Crown lands shall be subject to conditions of an approved lease applicable to the location from Alberta Environment and Parks or Alberta Agriculture and Forestry.
- 6.21.6 All parking must be provided on-site and parking areas, where required, shall be developed to the satisfaction of the *Development Authority*.
- 6.21.7 Provision of access shall be provided to the satisfaction of the *County*.

6.22 Manufactured Homes

- 6.22.1 All **Manufactured Homes** shall conform to the *Alberta Building Code*.
- 6.22.2 **Manufactured Homes** shall be factory built with walls of pre-finished baked enamel aluminum siding, or equivalent sound construction and appearance at the discretion of the **Development Authority**.
- 6.22.3 A **Manufactured Home** shall have:

- a) A minimum roof pitch of 5.0cm (1.97inches) of vertical rise for every 30.0cm (11.81inches);
- b) A minimum overhang of 15.24cm (6.0inches);
- c) A minimum length to width ratio of 3:1; and
- 6.22.4 Any exterior renovation requirements imposed by the **Development Authority** to a **Manufactured Home** shall be completed prior to the placement of the **building** on the site.
- 6.22.5 The undercarriage of a **Manufactured Home Mobile** shall be **screened** from view by the foundation or skirting similar to that of the siding materials or other means satisfactory to the **Development Authority**.
- 6.22.6 All additions, patios, porches, and skirting shall be of a quality and appearance equivalent to the **Manufactured Home** and reflect with the standard of the neighbourhood to the satisfaction of the **Development Authority**.
- 6.22.7 All connections to municipal water and sewer systems shall be adequately insulated.
- 6.23 Objects Prohibited or Restricted in Yards
- 6.23.1 No trucks, trailers, or tankers with a gross vehicle weight (G.V.W.) rating in excess of 4,082.0kg (9,000.0lbs), excluding school busses, shall be allowed in a *hamlet* residential *land use district*, excluding Zama City Residential (Z-R) and Zama City Residential-Business (Z-RB) districts, for longer than is reasonably required to load or unload such a vehicle.
- 6.23.2 No person shall keep in any yard, within a *hamlet* residential *land use district*, any object which in the opinion of the *Development Authority* contravenes the *County's Unsightly Premises Bylaw* and may be unsafe, unsightly, or adversely affects the amenities of the neighbourhood. This includes, but not limited to:
 - a) Dismantled or wrecked vehicles;
 - b) Farm / industrial / commercial equipment; and
 - c) Excavation, stockpiling, or storage of materials, explosives, flammable liquids, diesel fuel, and gasoline products, other than typically required for home use.
- 6.23.3 The storage of materials and equipment that are specifically intended as attractants for wildlife (eg. bear, coyotes, moose) shall not be permitted within *hamlets*, or within 800.0m (2,624.7ft) of Country Residential or Institutional *land use districts*.
- 6.24 Pressure Vessel Storage
- 6.24.1 All **Pressure Vessel Storage** containers shall be constructed, located, and inspected in accordance with the provisions of the *Alberta Safety Codes Act and/or Petroleum*

- Tank Management Association of Alberta (PTMAA), and its regulations.
- 6.24.2 No pressurized vessels over 45.36 kg (100 pounds) shall be allowed within the *hamlets* for residential purposes. *Temporary* use of pressurized vessels may be allowed at the *Development Authority's* discretion during winter conditions.
- 6.24.3 Pressurized vessels for the purpose of providing primary heat to any residential **building** within the **hamlet** shall not be permitted where natural gas is available. Where natural gas servicing is not available, pressurized vessels shall be considered **discretionary uses** and may be allowed at the discretion of the **Development Authority** to a maximum tank size of 125 gallons.
- 6.24.4 **Pressure Vessel Storage** facilities for materials, including but not limited to anhydrous ammonia, propane, and oxygen, with a liquid volume/capacity exceeding 45,460 L (10,000 gallons) shall not be allowed in the following areas:
 - a) Inside and within a 3.2km (2.0 mile) radius of the designated boundaries of any settlement, *hamlet* or town;
 - b) Within a 1.0 mile (1.6km) radius of any public or private school sites; or
 - c) Within a distance of 450.0m (1,476.0ft) from any existing **Dwelling Unit**.
- 6.24.5 Upon receipt of a *development permit* application for a *development* which includes a pressure vessel container with a liquid volume/capacity exceeding 4,546 L (1,000 gallons), the *Development Officer* may require the applicant to include:
 - a) A site plan detailing the location of each pressure vessel:
 - b) An approved emergency response plan detailing procedures in the event of a pressure vessel rupture or explosion; and
 - c) Where applicable, a contact person and the location of the nearest emergency response team provided by the product vendor.
- 6.24.6 Notwithstanding other provisions of this *Bylaw*, no residential *development* shall be allowed within 450.0m (1,476.0ft) of existing **Pressure Vessel Storage** with a liquid volume/capacity exceeding 5,460 L (10,000 gallons).
- 6.25 Private Sewage Treatment Systems
- 6.25.1 All private sewage treatment systems shall conform to the *Alberta Private Sewage Systems Standard of Practice 2015*, as amended from time-to-time.
- 6.25.2 All private sewage treatment systems shall require safety code permit approval prior to installation. Applications shall be accompanied by a site evaluation report indicating the need for such a system, as well as site suitability. Such site evaluation shall be carried out in accordance with the requirements outlined in the *Alberta Private Sewage Systems Standard of Practice 2015*, as amended from time-to-time.

- 6.25.3 Notwithstanding Subsection 6.25.1, the soil-based treatment component of a private treatment system shall:
 - a) Be located not less than 90.0m (295.3ft) from the shore of a permanent *water body* such as a lake, river, stream, or creek; or
 - b) Where a *principal building* is located between the system and a *water body*, the setback distance may be reduced in accordance with the minimum separation standards for the specific type of system, as identified within the *Alberta Private Sewage Systems Standard of Practice 2015*, as amended from time-to-time.

6.26 Projection over Yards

- 6.26.1 The portions of and attachments to a main *building* which may project over or onto a minimum *yard setback* are as follows and illustrated in Figure 17:
 - a) On a site in a residential district, architectural or ornamental features, such as a cornice, sill, canopy or eaves which do not project more than one-half of the minimum side yard required for the site, but not less than 1.2m (3.94ft) from the side boundary of the site, for maintenance and access purposes;
 - b) A chimney which projects 0.6m (2.0ft) or less provided that in each case it is not less than 0.9m (3.0ft) from the side property line; and
 - c) Unenclosed steps with or without a landing and less than 0.61m (2.0ft) above the surface of the yard if they do not project more than 2.4 m (7.9ft) over or on a minimum front or rear yard or more than 0.9m (3.0ft) in a side yard.

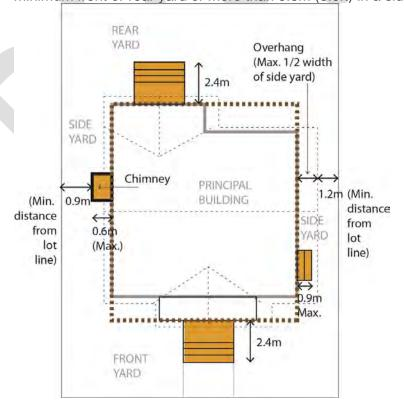


Figure 17. Projections Over Yards

6.27 Recreational Vehicles

- 6.27.1 Within any *hamlet* residential *land use district*.
 - a) No more than one (1) **recreational vehicle** shall be allowed to be stored on a **lot**,
 - No recreational vehicle shall be permitted on a lot that does not contain a principal building; and
 - c) Notwithstanding section (b) above, a *recreational vehicle* may be located on a *lot* during the construction of a *principal building*.
- 6.27.2 Within all *land use districts*, excluding *hamlet* residential *land use districts*, no more than two (2) *recreational vehicles* shall be stored on a *lot* except where approved by the *Development Authority*.

6.28 Recreational Uses

 a) A Recreation Centre or Lodge may have accessory buildings available for the lodging of its patrons. A Recreation Centre or Lodge shall not provide any form of permanent habitation of the rooms by its patrons;

6.29 Residential Sales Centre

- 6.29.1 A *development permit* application for a **Residential Sales Centre** shall be accompanied by the following information in addition to the information required within Section 4.6 of this *Bylaw*:
 - a) A context plan identifying the nature of land uses and developments within a 60.0m (196.9ft) radius of the subject site;
 - b) A description of the exterior finish materials and colours for any structure including any proposed hoardings or false facades;
 - c) Drawings showing the location, area, height, construction material, colour and method of support for any proposed on-site identification or advertising signs shall be displayed on a hoarding or false facades;
 - d) Drawings showing the area, height, construction materials and method of support for any proposed off-site Directional Signs, and a description of the proposed location for the Signs; and
 - e) The security amount required within Subsection 6.29.5.
- 6.29.2 A *development permit* for a **Residential Sales Centre** shall be valid for a period of time specified by the *Development Authority* having regard for the amount of land or

- development being marketed, but in no case shall exceed two (2) years.
- 6.29.3 Prior to the commencement of any clearing, excavation or other work in respect of the construction of the **Residential Sales Centre**, the permit holder shall:
 - a) Contact an Alberta Land Surveyor to survey the proposed *lots* in accordance with the plan of *subdivision*;
 - b) Provide access to the Residential Sales Centre such that the total unobstructed distance from a fire hydrant / fire pond to the principal entrance of each Residential Sales Centre is not more than 90.0m (295.3ft) or such distance as approved by Fire Rescue Operations. An access Road(s) shall be constructed to Mackenzie County's General Municipal Improvement Standards suitable for fire truck use; and
 - c) Have erected on the site a Sign bearing the words: "This Residential Sales Centre has been approved for the sole purpose of marketing homes in this area. Be advised that this Residential Sales Centre cannot be sold or occupied as a residential dwelling until such time that it has been approved for occupancy by Mackenzie County. For more information call – Insert Developer Name and Phone Number".
- 6.29.4 Where full services are not available to the site, a **Residential Sales Centre** shall be provided with a sanitary privy which meets the standards of all applicable health and safety legislation.
- 6.29.5 In the event either:
 - a) The owner of the site on which a Residential Sales Centre is located fails to enter into an Development Agreement with the County within one (1) year following the issuance of a development permit for the Residential Sales Centre; or
 - b) The owner of the site on which a **Residential Sales Centre** is located fails to register a plan of **subdivision** for the subject lands in accordance with an approval granted by the Subdivision Authority within one (1) year following the issuance of a **development permit** for the **Residential Sales Centre**; or
 - c) The Residential Sales Centre is found not to meet the requirements of the development permit issued therefore or otherwise fails to meet the requirements of this Bylaw, or
 - d) The owner of the site on which a **Residential Sales Centre** is located fails to adhere to the requirements of any Residential Servicing Agreement entered into with the **County** respecting the subject lands; or
 - e) The *development permit* for a **Residential Sales Centre** expires without a replacement having been issued.
 - The owner of the site on which a **Residential Sales Centre** is located shall immediately remove the **Residential Sales Centre** from the site, fill in any

excavations within the site and shall return the site and the surrounding lands to substantially the same condition in which the site was prior to excavation for the **Residential Sales Centre**. The owner of the site on which a **Residential Sales Centre** is to be located shall deposit and shall maintain with the **County**, by way of cash or Letter of Credit to the satisfaction of the Chief Administrative Officer, security in the amount of ten thousand (\$10,000.00) against the requirements of this section. The said security, or so much thereof is then remaining, shall be returned, without liability for interest, upon either:

- The work outlined herein having been completed to the satisfaction of the *Development Authority*; or
- ii. A development permit for the conversion of the Residential Sales Centre to a Dwelling – Single Detached having been issued in accordance with this Bylaw.
- 6.29.6 The owner of the site on which a **Residential Sales Centre** is located shall, within two (2) weeks or otherwise determined by the **Development Authority** following the placement of **basement** or foundation walls, provide to the **Development Officer** a Real Property Report confirming the location of the same on the site.
- 6.29.7 A *development permit* converting a **Residential Sales Centre** to a **Dwelling – Single Residential** may not be issued unless and until a Construction Completion
 Certificate has been issued, respecting all municipal services to the site in accordance with a Development Agreement made with the **County**.
- 6.29.8 Upon the issuance of a *development permit* for a **Residential Sales Centre**, the *County* may register a caveat against the title to the subject lands advising prospective purchasers that the said lands have not been approved for residential occupancy. Any such caveat registered by the *County* shall be discharged up the earlier of:
 - a) The removal of the **Residential Sales Centre** in accordance with the requirements of Subsection 6.29.5 and
 - b) The issuance of a *development permit* for the conversion of the **Residential**Sales Centre to a **Dwelling Single Detached** in accordance with this *Bylaw*.

6.30 Service Stations and Bulk Fuel Storage

- 6.30.1 Petroleum Tank Management Association of Alberta (PTMAA) is the designated approval authority for administration of Alberta Fire Code for Mackenzie *County* as it relates to petroleum and / or bulk fuel product storage and system construction, registration, upgrading, testing, closure, maintenance and operation standards.
- 6.30.2 Prior to submitting a *development permit* application for **Service Station** and **Bulk Fuel Storage And Distribution**, the applicant shall be required to seek a permit from PTMAA by submitting a completed application form and related information. The applicant will be required to submit the approved permit from PTMAA as part of their *development permit* application.

- 6.30.3 The setback requirements for the above-ground and underground storage tanks from **buildings** and property lines shall be to the satisfaction of PTMAA.
- 6.30.4 All parts of the site to which vehicles may have access shall be hard-surfaced if the property is accessed from a paved public *road* or *lane*, and drained to the satisfaction of the *Development Authority*.
- 6.31 Setbacks from Sour Gas Facilities and Gas and Oil Wells
- 6.31.1 A *development* in proximity to sour gas facilities and oil and gas wells must be in accordance with the *Subdivision and Development Regulation*.
- 6.32 Setbacks from Railway Right-of-way
- 6.32.1 The minimum setback from railway right-of-way and station grounds for **buildings** shall be as follows:
 - a) 30.0m (98.4ft) for all commercial, industrial, institutional, and recreational *developments* or at the discretion of the Development Authority; and
 - b) For residential and other sensitive land use *developments:*
 - i. 30.0m (98.4ft) in conjunction with a 2.5m (8.2ft) high earthen berm with 2.5m (8.2ft) to 1.0m (3.3ft) side slopes, adjoining and parallel to the railway right-of-way with returns at the ends; or
 - ii. 120.0m (393.7ft) in the absence of a berm.

6.33 Setbacks from Slopes and Waterbodies

- 6.33.1 Where a parcel of land borders on or contains a slope greater than fifteen percent (15%) the following minimum *development* setback from the top of the bank shall not be less than two times the height of the slope measured vertically from the toe of the slope to the top of the bank (refer to Figure 18).
- 6.33.2 As part of the *development permit* application for developments *adjacent* to slopes, the applicant shall be required to submit a sketch including the assessment of the slope percentage.

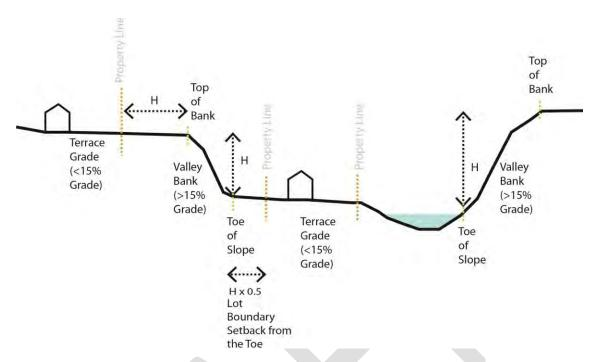


Figure 18. Setbacks From Slopes

- 6.33.3 Where *development* is proposed to locate on a bench below the bank top, the *development* will be required to meet the setback requirement from both the upper and lower benches.
- 6.33.4 Notwithstanding the above, the **Development Authority** may increase a minimum **development** setback where deemed necessary.
- 6.33.5 A required minimum *development* setback from a top of the bank may only be relaxed if it can be shown through an acceptable geotechnical analysis that the proposed *development* site is suitable for the proposed *development*.
- 6.33.6 No *lot* boundary shall be closer to the top of the bank of a slope than the height of the slope measured vertically from the toe of the slope to the top of the bank.
- 6.33.7 Where a parcel of land borders on or contains a *water body* the *building* setback from the top of the bank shall not be less than 30.5m (100.0ft).
- 6.33.8 In making a decision on the setback from a *water body*, the *Development Authority* may refer the application for a *development permit* to Alberta Environment and Parks (AEP) for comments prior to issuing a permit. If AEP requires that the setback be greater than stated in this *Bylaw*, the provincial standard will apply.

6.34 Shipping Containers

- 6.34.1 Residential Use
- 6.34.1.1 **Shipping Containers** may be used as a residential use:
 - a) Within the Agricultural District (A) as a *principal building* and **Dwelling Unit** at the discretion of the **Development Authority** and shall require a *development*

permit.

- b) Within all *Hamlet* Residential and *Country Residential land use districts* (H-R1, H-R1A, H- R1B, H-R2, H-CR, CREC, CR, CR2, and Z-RB) as an *Accessory Building* to the *principal building* and shall require a *development permit* and be considered a *Garden Suite*.
- 6.34.2 Storage Use
- 6.34.2.1 **Shipping Containers** may be used as a storage use in all *land use districts* and shall be considered an **Accessory Building** to the *principal building*, except within the Zama City Mixed Use District (Z-MU) where they may be considered a *principal building*.
- 6.34.2.2 Shipping Containers shall:
 - a) Be used for storage purposes excluding any dangerous or hazardous materials;
 - b) Be restricted within any front yard; and
 - c) Be positioned within a side or rear yard of a *principal building*.
- 6.34.2.3 Within all *Hamlet* Residential, Country Residential, Highway Commercial, Town Centre and Commercial Centre *land use districts* (H-R1, H-R1A, H-R1B, H-R2, H-RA, H-CR, CREC, CR, CR2, H-HC, H-TC and H-CC) a **Shipping Container** shall:
 - a) Require a development permit;
 - b) Be visually **screened** from public **roads** and neighbouring properties to the satisfaction of the **Development Authority**; and
 - c) Not exceed the maximum number of one Shipping Container per lot.
- 6.34.2.4 Within all Industrial, Agricultural and Forestry *land use districts* (A, H-LI, H-HI, RIL, RIG, Z-I and F) all **Shipping Containers** shall:
 - a) Be visually screened from public roads and neighbouring properties to the satisfaction of the Development Authority;
 - b) Not be restricted to any maximum number; and
 - c) Have a maximum height, if multiple Shipping Containers are stacked or one standalone Shipping Container, in accordance with height regulations of the applicable land use district.
- 6.34.2.5 Within the Airport, Institutional, Recreational, Urban Fringe *land use districts* (AP, I, REC1, REC2, and UF) **Shipping Containers** shall:
 - a) Require a development permit;
 - b) Be visually screened from public roads and neighbouring properties to the

satisfaction of the **Development Authority**;

- Not exceed a maximum number of Shipping Containers per *lot* determined by the *Development Authority*; and
- d) Have a maximum height, if multiple Shipping Containers are stacked or one standalone Shipping Container, in accordance with the relevant land use district.

6.35 Solar Farms

6.35.1 A **Solar Farm** shall:

- a) Provide *development* setbacks in conformance with setback requirements of the applicable *land use district* or to the satisfaction of the *Development Authority*;
- b) Not create undue glare on neighbouring parcels or public roadways; and
- c) Have a total combined area of ground coverage of 0.40ha (1.0ac) or greater and may be located on one or more *parcels of land*.

6.35.2 A **Solar Farm** may:

- a) Be required to provide a landscaping plan indicating landowner efforts to control soil erosion and weeds;
- b) Be required to provide a decommissioning and or mitigation plan in order to enusure that the subject lands return to their original state if the **Solar Farm** is decommissioned; and
- c) Require approval from the Alberta Utilities Commission (AUC) and any other provincial or federal agency or utility company prior to the operation of any grid-connected **Solar Farm**.

6.36 Swimming Pools and Hot Tubs

- 6.36.1 Private outdoor above and below-ground swimming pools and hot tubs shall conform to the following requirements, as outlined in Figure 19:
 - a) Pools and hot tubs shall not be allowed on properties located within 20.0m (65.6ft) from the top or bottom of the escarpment bank or from any steep slope where the grade exceeds fifteen percent (15%);
 - b) The entire area of the pool or hot tub shall be protected by a fence, *building*, wall, or enclosure that can prevent access by unauthorized persons, and the height of the fence above the outside ground level shall be not less than 1.8m (5.9ft);
 - c) Openings for access through the fence or enclosure around a pool or hot tub shall be protected by a gate that is:

- i. The same height as the fence or enclosure;
- ii. Equipped with a self-closing device; and
- iii. Equipped with a self-latching device on the inside of the gate located not less than 1.5m (4.9ft) above the ground level;
- d) Shall not be located within any required front yard.

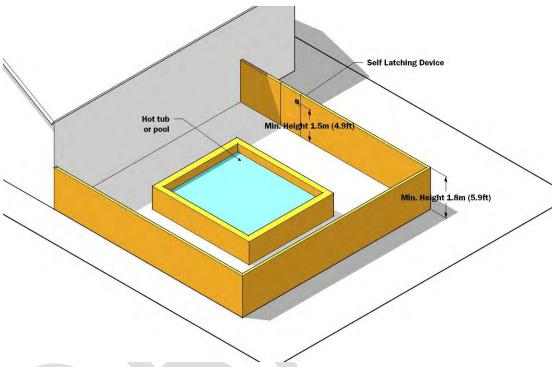


Figure 19. Swimming Pools

6.36.2 All above-ground, pre-manufactured swimming pools with a water volume more than 6.12m³ (216.12ft³) shall require a *development permit*.

6.37 Tarp Shelters

- 6.37.1 A tarp shelter shall not be permitted in districts that do not explicitly allow tarp shelters.
- 6.37.2 A tarp shelter shall be considered a *temporary* Accessory Building structure if it is the principal use and may be considered a permanent use if accessory to a principal use.
- 6.37.3 An application for a *development permit* for a tarp shelter shall specify a timeline for construction of a permanent *building*.
- 6.37.4 A *development permit* for a *temporary* tarp shelter shall be for a two (2) year period with the option for renewal for a maximum of four (4) years.

6.38 Topsoil Removal

- 6.38.1 A *development permit* is required for the removal or stockpile of topsoil for non-agricultural purposes.
- 6.38.2 A **development permit** for topsoil removal shall only be granted to a property located within a **land use district** where the commercial sale of topsoil is allowed, and where it is shown to the satisfaction of the **Development Authority** that the land or **adjacent** land will not be adversely affected by the removal of the topsoil.
- 6.38.3 An application for the removal of topsoil may be referred to Alberta Environment and Parks (AEP) for advice.

6.39 Tourist Homes

- 6.39.1 Where listed as a *permitted use* or *discretionary use*, a **Tourist Home** shall be developed and operated in accordance with the following regulations in order to ensure that associated impacts do not unduly affect the amenities of other residential properties within a *building*, site or neighbourhood:
 - a) The maximum number of bedrooms in a **Dwelling Unit** used for a **Tourist Home** shall be four (4), with a maximum of two (2) guests per bedroom;
 - b) Parking shall be provided in accordance with the parking requirements of Section 8:
 - c) A **Tourist Home** shall not cause nuisances to **adjacent** properties;
 - d) A **Development Officer** may inspect a **Tourist Home** to ensure conformance with the associated **development permit** and this **Bylaw**.
 - e) The operator of the **Tourist Home** shall:
 - Not advertise the **Tourist Home** unless in possession of a valid **development** *permit* at the time the advertisement is placed and displayed;
 - ii. Not display any form of on-site advertising related to the **Tourist Home**; and
 - iii. Ensure that the **building** conforms to the Alberta Building Code.

6.40 Township Road 1062 (88 Connector Road) Setback

- 6.40.1 Minimum setback for development along the south side of Township Road 1062 (88 Connector Road) shall be 82.3m (270.0ft) to maintain the future use as a major utility corridor.
- 6.41 Waste Management Setbacks
- 6.41.1 A *development* in proximity to landfills and waste sites must be in accordance with the

Subdivision and Development Regulation.

6.42 Wildland/Urban Interface Developments – Remote Areas

- 6.42.1 When, in the opinion of the **Development Authority**, a proposed **development** would be located in an area which may be a significant wildfire hazard area, or too remote for existing municipal services to be effective in an emergency, the **Development Authority** shall consider the following as a condition(s) to the issuance of a **development permit** for new development:
 - a) The suitability of the site for the proposed use;
 - b) Measures which can be taken to reduce fire hazard may include (as shown in Figure 20), at the discretion of the **Development Authority**, but not limited to:
 - i. A 10.0m (32.8ft) minimum radius around all structural *developments* on the site which should be free of all trees, shrubs and fine fuels;
 - ii. A reduced fuel zone radius of 20.0m (65.6ft) minimum from (i) above in which flammable trees are thinned, all dead & down and dead standing material is removed, all branches, living, or dead, on residual coniferous trees shall be removed to a height of 2.0m (6.6ft) above ground level;
 - iii. The installation of **spark arresters** on all fire-places and chimneys;
 - iv. Access standards shall meet FireSmart recommended guidelines and may include the provision of an emergency access;
 - v. Roofs to be constructed of non-combustible or combustion retardant materials meeting a minimum ULC Class C rating;
 - vi. The provision of an adequate on /off-site water supply and equipment for firefighting purposes such as fire extinguishers. A recommended water supply for residential *developments* is a minimum of 49.5 gallons (225.0L); and
 - vii. All above-ground propane and overhead fuel storage tanks, greater than 100.0 gallons (454.6L), shall have a minimum of 3.0m (9.8ft) non-combustible clearance from wildland fuels.

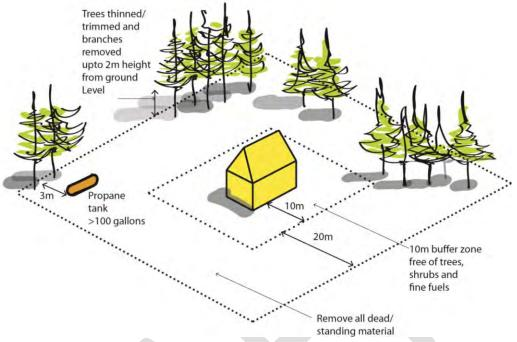


Figure 20. Fire Hazard Reduction

- 6.42.2 When, in the opinion of the **Development Authority**, a proposed **development** would be located in an area which may be susceptible to wildfires from on-site or **adjacent** forested areas, the **Development Authority** may consult with Alberta Wildfire Management on FireSmart recommendations prior to the issuance of a **development permit**.
- 6.43 Zoning Overlay for NW 29-106-15-W5M
- 6.43.1 For residents living on NW 29-106-15-W5M **Shop Farm** is considered a *permitted use*.
- 6.43.2 In which **Livestock** is allowed, the following shall apply:
 - a) Livestock shall be limited to no more than one (1) animal unit per 0.40 ha (1 acre) or part thereof, to a maximum of ten (10) animal units as defined in the following table:

Type of Livestock	Number of Animals Equivalent to One Animal Unit
Cow (Plus calf under 6 months)	1
Horses and Other Equine Animals	1
Sheep/Goats	2
Pigs	2
Fowl	12

b) **Livestock** consisting of up to three (3) hens shall be exempt from contributing to an animal unit count.

- c) Adequate fencing and/or buffering shall be constructed to the satisfaction of the **Development Authority** to ensure the on-site confinement of **Livestock** and to reduce the impact of noise, odour or visual presence on surrounding properties.
- d) Adequate measures, if required by Alberta Agriculture, Food and Rural Development and/or the local Health Authority, for the disposal of animal wastes shall be provided to the satisfaction of the **Development Authority**.

6.44 Zoning Overlay for Fort Vermilion Land Uses

6.44.1 Within the *Hamlet* of Fort Vermilion, additional uses may be *permitted* or *discretionary* if identified within the Fort Vermilion Use Overlay in a *land use district*.

6.45 Zoning Overlay for 100 Street in La Crete

- 6.45.1 The minimum required setback for *development* along the east side of 100 Street from the north side of 94 Avenue to the south side of Township Road 1062/La Crete North Access is 20 meters (65 feet) from the existing 100 Street *road* right-of-way boundary.
- 6.46 Zoning Overlay for the Fort Vermilion (Wop May Memorial) Airport Vicinity and the La Crete Airport Vicinity

6.46.1 This Overlay applies to those lands in the vicinity of the Fort Vermilion (Wop May Memorial) and La Crete airports, as shown in Figures 21 and 22.



Figure 21. Fort Vermilion (Wop May Memorial) Airport Vicinity

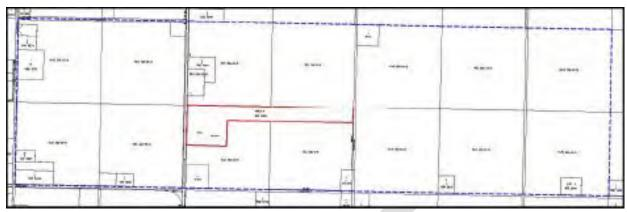


Figure 22. La Crete Airport Vicinity

- 6.46.2 Those *permitted* and *discretionary* uses outlined in the specific *land use district* apply to the subjects lands. However, if those land uses create conflicts such that they may attract birds, create electrical disturbances, create dust or smoke, or are in any other way deemed to be incompatible with the safe operations of the subject airport, they may be refused.
- 6.46.3 Notwithstanding Section 4.3 of this **Bylaw**, no **development** may take place unless a **development permit** has been issued, with exception of the following:
 - a) The carrying out of works of maintenance or repair to any existing *building* if those works do not include structural alterations or major works of renovation;
 - b) A *building* referred to in this subsection that is used for the purposes for which construction was commenced;
 - c) The erection or construction of gates, fences, walls, or other means of enclosure less than 1.8 metres in height;
 - d) A temporary building, the sole purpose of which is incidental to the erection of a building for which a permit has been issued under the provisions of this Bylaw; and
 - e) The maintenance and repair of public works, services, and utilities carried out or on behalf of federal, provincial, or municipal public authorities and land, which is publically owned or controlled.
- 6.46.4 Approval of a *development* shall be at the discretion of the *development authority*. The impact of the proposed *development* on the operations of the airport, and the impact of the airport operations on the proposed *development* shall be the primary consideration of the *Development Authority*.
- 6.46.5 The **Development Authority** shall review all **development permit** applications for their potential to attract birds or create dust, smoke, or electronic interference with aviation related installations and determine if the impacts are significant and should preclude the approval of the **development**.

- 6.46.6 In addition to Section 4.6 of this **Bylaw**, the **Development Authority** may provide additional conditions of approval to any **development permit** for any location within the airport vicinity, including but not limited to;
 - a) The maximum height for any object, structure, or natural object shall be in accordance with the most current Airport Vicinity Protection Area (AVPA) bylaw;
 - b) That a caveat be registered on title with respect to maintaining tree heights at an acceptable level;
 - c) Any other conditions which are similarly designed to ensure nothing on the land interferes with airport safety or operations.
- 6.46.7 The **Development Authority** reserves the right to refuse any **development** which may be particularly sensitive to noise.

7 Landscaping, Screening and Sound Barriers

- 7.1 Landscaping and Screening
- 7.1.1 Native vegetation found on a site shall be maintained where possible to the satisfaction of the *Development Authority*.
- 7.1.2 Any area required to be landscaped may, at the discretion of the **Development Authority**, be loamed and planted with grass, trees, shrubs, and/or flowers, or similar materials or a combination thereof, which will enhance the appearance of the site and complement the **development** on the site.
- 7.1.3 Rural industrial subdivisions and residential subdivisions may require *screening* and/or vegetated buffer strip around the outside perimeter of the subdivision at the discretion of the *Development Authority*.
- 7.1.4 A 20.0m (65.6ft) landscaping buffer shall be required for all **development adjacent** to Highway 88.
- 7.1.5 The **Development Authority** may require any **discretionary use** to be **screened** from view with a vegetated buffer strip and/or other **screening** of a visually pleasing nature, satisfactory to the **Development Authority**.
- 7.1.6 Low Impact Development (LID) features should be incorporated into commercial developments. Examples of LID are; landscape conservation, green roofs, rain gardens and rain barrels.
- 7.1.7 Trees and shrubs shall be setback at least 1.5m (5.0ft) from the side and rear property lines to avoid overgrowth and leaf shed into neighbouring properties. No setback is required for the front property line. Owners of the trees and shrubs are responsible for their upkeep and maintenance, and to ensure they do not negatively impact neighboring properties.
- 7.1.8 **Screening** materials shall be satisfactory to the **Development Authority** and may consist of landscaping, trees, berms, hedges, opaque fencing, decorative walls, architectural features, similar techniques or any combination thereof.
- 7.1.9 Where landscaped strips are required they shall be a minimum of 3.1m (10.2ft) in width and consist of a combination of grass, shrubs, and trees or as directed by the **Development Authority**. Decorative paving materials may be used instead of landscaping at the discretion of the **Development Authority**.
- 7.1.10 **Screening** techniques and/or sound barriers may be used where a:
 - a) Commercial or industrial use abuts a residential *land use district*,
 - b) **Dwelling Row** abuts a residential *land use district* where *development* is limited to **Dwelling Single Family** or **Dwelling Duplex**.
- 7.1.11 The **Development Authority** may require additional setbacks as a means of minimizing

- conflicts between conflicting land uses, including but not limited to, incompatible uses that abut a railway line.
- 7.1.12 The **Development Authority** may prescribe or approve **screening** for uses which involve the outdoor storage of goods, machinery, vehicles, **building** materials, waste materials or other similar uses.

7.2 Sound Barrier

7.2.1 Sound barriers may be required where truck parking areas **abut** a residential use or **land use district**.

8 Parking

- 8.1 General Parking Requirements
- 8.1.1 The following requirements shall apply to all parking facilities required by this *Bylaw*.

 Notwithstanding the requirements of this part, specific rules contained in any *land use district* shall govern the parking and loading requirements for that *land use district*.
- 8.1.2 Where barrier free parking stalls are provided, such stalls shall be marked by signs on posts or on the wall of the *building* in a manner that they remain visible year round. Signage shall also be painted onto the parking lot surface.
- 8.1.3 Where the parking lot is designed with specific entry and exit, signage shall be placed on posts clearly marking the entry and exit. Such signs shall be placed in accordance with standard **Sign** requirements and to the satisfaction of the **Development Authority**.
- 8.1.4 Unless otherwise allowed by the **Development Authority**, the minimum dimensions for the design of parking facilities shall be as set out in Table 1 and illustrated in Figure 23.

Α	В	С	D	E
Stall Width	Parking Angle (Degrees)	Aisle Width	Stall Depth Perpendicular to Aisle	Parking Unit Depth
7.0m (23.0ft)	0° Parallel	One Way: 3.5m (11.5ft)	2.9m (9.5ft)	One Way: 6.4m (21.0ft)
		Two Way: 7.0m (23.0ft)		Two Way: 12.8m (42.0ft)
3.1m (10.2ft)	45°	4.0m (13.1ft)	6.1m (20.0ft)	16.0m (52.5ft)
3.1m (10.2ft)	60°	5.5m (18.0ft)	6.4m (21.0ft)	18.3m (60.0ft)
3.1m (10.2ft)	90°	7.3m (24.0ft)	5.8m (19.0ft)	18.9m (62.0ft)

Table 1. Parking Dimensions

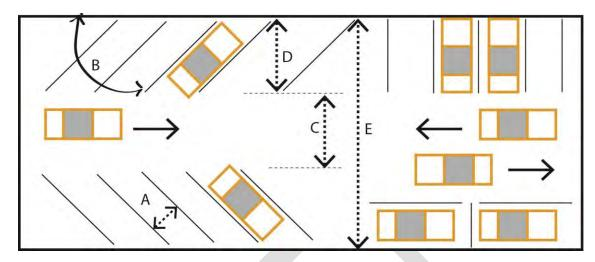


Figure 23. Parking Diagram

8.2 Minimum Parking Stall Requirements

- 8.2.1 Unless otherwise specified by the *Development Authority*, the parking standards outlined in Table B Minimum Parking Standards shall apply to all *land use districts*.
- 8.2.2 All commercial and/or industrial uses shall provide one (1) parking stall per full-time employee and one (1) parking stall per two (2) part-time employees unless otherwise specified in Table B.

Use	Minimum Parking Requirements
AUCTION FACILITY	Indoor: 1 stall per 45.0m ² (484.4ft ²) of gross <i>floor area</i>
	Outdoor: 30 parking stalls per acre of the ground area used for auction sales
AUTOMOTIVE & EQUIPMENT REPAIR, MINOR, AUTOMOTIVE & EQUIPMENT REPAIR, MAJOR AND	1 stall per 45.0m ² (484.4ft ²) of gross <i>floor area</i>
AUTOMOTIVE SALES AND RENTAL	
BED AND BREAKFAST	1 stall per vehicle owned, plus 1 stall for each guest room

BUSINESS	
PLACE OF WORSHIP	1 stall per 4 seating spaces
DWELLING – APARTMENT	1 stall per 1 bedroom unit; 1.5 stalls per 2 bedroom unit; 2 stalls per 3 bedroom unit; 1 stall per 3 Dwelling Units for visitors
DWELLING – DUPLEX	6 stalls
DWELLING – ROW	2 stalls per Dwelling Unit plus 1 stall per 3 Dwelling Units for visitor parking
DWELLING – SINGLE FAMILY	1 stall per vehicle owned, plus 1 additional stall
PERSONAL SERVICE ESTABLISHMENT	1 stall per 30.0m ² (323.0ft ²) of gross <i>floor area</i>
AIRPORT	1 stall per 162.6m ² (1,750.2ft ²) of gross <i>floor area</i> plus 1 parking stall per full-time employee and 1 parking stall per 2 part-time employees.
HOSPITAL	1 stall per 4 patients or resident beds plus, 1.5 stalls per employee required during the maximum work shift
HOTEL/MOTEL/ INDUSTRIAL CAMP	1 stall per guest room, plus additional stalls in accordance with the parking requirement of this section for any other use that forms part of the Hotel/Motel/ Industrial Camp
MANUFACTURED HOME COMMUNITY	2 stalls per lot plus 1 stall per 5 lots for visitor parking
HEALTH SERVICE	1 stall per 30.0m ² (323.0ft ²) of gross <i>floor area</i>

PROFESSIONAL, FINANCIAL, OFFICE AND BUSINESS SERVICE	1 stall per 45.0m ² (484.4ft ²) of gross <i>floor area</i>
RECREATIONAL FACILITY / Theatre And Cinema	1 stall per 30.0m ² (323.0ft ²) of gross <i>floor area</i> or as required by the <i>Development Authority</i>
RESTAURANT	1 stall per 3 seats
RETAIL	1 stall per 30.0m ² (323.0ft ²) of gross <i>floor area</i>
EDUCATION FACILITY – Elementary and Junior High	1 stall per 20 students based on the projected design capacity
EDUCATION FACILITY – Senior High	4 stalls per 20 students based on the projected design capacity
RESIDENTIAL SALES CENTRE	1 stall per 100.0m ² (1076.9ft ²) of <i>floor area</i> of the Residential Sales Centre
Any Other Use	1 space per 37.2m ² (400.0ft ²) of gross <i>floor area</i>

Table B. Minimum Parking Standards

8.2.3 All minimum parking standards may be subject to revision at the discretion of the **Development Authority** on a "case by case basis".

9 Signs

9.1 General Requirements for Signs

- 9.1.1 No **Sign** of advertising, directional or information nature that is attached to the ground or to any exterior surface of a **building** or structure shall be installed unless the **Development Authority** has approved a **development** application for this purpose.
- 9.1.2 All **Signs** shall be kept in a safe, clean, and tidy condition, and may be required to be renovated or removed if not properly maintained.
- 9.1.3 A **Sign** height must not exceed the maximum *building height* allowed in the *land use district* or the height of the *principal building* on the subject property.
- 9.1.4 A **Sign** shall not;
 - a) Obstruct the orderly and safe flow of vehicular or pedestrian traffic;
 - b) Break **sight triangle** regulations within Section 6.10 of this **Bylaw**;
 - c) Unduly interfere with the amenities of the land use district and / or road / highway Corridor in which they are located and / or adjacent to;
 - d) Affect the use, character, enjoyment or materially interfere with the value of neighbouring properties; and
 - e) Contain poor visuals or aesthetics.
- 9.1.5 In considering of a *development permit* application for **Signs**, billboards, or advertising material, the *Development Authority* may consider such factors as:
 - a) Location of the proposed signage;
 - b) Distance from a roadway;
 - c) Size:
 - d) Height;
 - e) Method of illumination;
 - f) Quality, aesthetic character and finishing of Sign construction; and
 - g) Such other considerations as the **Development Authority** may deem to be relevant.
- 9.1.6 A **Sign** in rural areas shall be located a minimum of:
 - a) 200m (656.2ft) from regulatory **Signs**;
 - b) 3.1m (10.2ft) from the outer edge of the *road* or not less than 1.5m (4.9ft) from the

- property line if on private property; and
- c) 1.5m (5.0ft) to a maximum of 2.5m (8.2ft) in height above the shoulder of the *road*.
- 9.1.7 A **Sign** in a *hamlet* shall be located a minimum of:
 - a) 20.0m (66.0ft) from a regulatory **Sign**;
 - b) 1.5m (5.0ft) from the curb / sidewalk;
 - c) 2.0m (6.6ft) above the curb / sidewalk; and
 - d) Notwithstanding a) through c) **Signs** located along 100 Street in the *hamlet* of La Crete shall have a minimum setback of 7m (23 feet) and a maximum setback of 10m (33 feet) starting from 9205-100 Street (Mackenzie County Office) North to the intersection of the Secondary Road 697 (La Crete Access).

9.2 Illuminated or Electronic Message Signs

- 9.2.1 Illuminated or electronic message signs shall:
 - a) Not be allowed within residential districts;
 - b) Have the ability to be dimmed to a level of satisfaction determined by the **Development Authority**;
 - c) Not create hazards for pedestrians or motorists;
 - d) Shall not have a light level exceeding 300 nits between the time of sunset and sunrise, nor 5,000 nits at other times; or
 - e) Not display an intermittent flashing, rotating or moving light.
- 9.2.2 Flashing, animated or interior illuminated Signs shall not be permitted in developments where they might, in the opinion of the Development Authority, affect residents in adjacent housing or residential areas; or interfere with the interpretation of traffic Signs or controls, or vehicular safety.
- 9.2.3 No **Signs** shall be illuminated unless the source of light is suitably shielded and must not pose a safety hazard to an *adjacent* site or *road*.
- 9.2.4 Wiring and conduits for electrified **Signs** must be concealed from view.

9.3 Temporary Signs

- 9.3.1 **Temporary** Signs that are not attached to the ground, a **building**, or structure, and are portable, such as A-board Signs, construction site identification Signs, changeable copy portable Signs, election candidate Signs, **temporary** community event Signs and real estate Signs, do not require **development permits** but must contact the Municipal office and conform to the requirements of this **Bylaw**.
- 9.3.2 **Temporary Signs** for events such as election candidate **Signs** and community event **Signs** shall be removed within three (3) days after conclusion of the event.

9.4 Sign Removal

- 9.4.1 Where the **Development Authority** finds a **Sign** that contravenes the provisions of this **Bylaw**, is abandoned, or in bad repair, they may by notice in writing, served personally or by registered mail, order the **registered owner**, person in possession of the land or **building**, or the person responsible for the **Sign** to:
 - a) Remove the **Sign** within ten (10) days after receipt of the notice;
 - b) Take such measures as are specified in the notice to alter the **Sign** so it complies with the provisions of this **Bylaw**; or
 - c) Take such measures as are specified in the notice to refurbish or alter the Sign.
- 9.4.2 For *temporary* Signs, the *Development Authority* or Enforcement Officer may remove Signs that do not conform to this *Bylaw*, is abandoned, or in bad repair. All costs associated with the removal of the Sign may be charged back to the owner of the Sign with a minimum charge of \$50.00.

10 Land Use Districts

10.1 Agricultural (A)

10.1.1 **Purpose:** To provide for intact quarter sections of agricultural lands for a wide range of agricultural uses.

10.1.2 **Permitted and Discretionary Uses**

Permitted and discretionary oses	Discretionary
Accessory Building	Abattoir
Agriculture	Agricultural Supply Depot
Apiary	Auction Facility
Automotive Equipment and Vehicle	Automotive Equipment and Vehicle
Services, Minor	Services, Major
Bed and Breakfast	Bulk Fuel Storage and Distribution
Bunkhouse	Cemetery
Cabin	Communication Tower
Contractor Services without Outdoor	Confined Feeding Operation
Storage	
Dugout	Contractor Services with Outdoor
	Storage
Dwelling – Single Detached	Day Care Facility
Dwelling Unit	Day Care Home
Garden Suite	Enviro-Tank
Government Service	Industrial Camp
Home Based Business Medium	Intensive Recreational Use
Home Based Business Minor	Kennel
Manufactured Home – Mobile	Natural Resource Extraction
Manufactured Home – Modular	Natural Resource Processing
Private Garage	Pressure Vessel Storage
Public Utility	Residential Sales Centre
Shipping Container	Salvage Yard
Shop – Commercial	Rifle/Skeet Range
Shop – Farm	Secondary Suite
Shop – Personal	Solar Farm
Tourist Home	Temporary/Portable Unit
	Veterinary Clinic
	Waste Management
	Waste Transfer Station
	Woodlot Management

An **Apiary** shall be considered a **discretionary use** if it is within:

- a) 150.0m (492.0ft) of a school or other public meeting place; or
- b) 30.0m (98.5ft) of or within a multi-parcel residential, commercial or industrial *subdivision*.

10.1.3 **Development Regulations**

- 10.1.3.1 Within the Agricultural (A) district a quarter section may be subdivided once to allow for:
 - a) Two *parcels of land*, where one parcel must have a minimum area of 8.1 hectares (20 acres) up to a maximum area of 32.4 hectares (80 acres); or
 - b) Three *parcels of land*, where one parcel is the balance of the quarter section and the other two parcels are any two of the following:
 - i. Existing dwelling;
 - ii. Vacant lot for a new dwelling; or
 - iii. Fragmented parcel.
 - c) A new parcel for a residential use shall have a parcel area as follows:
 - i. Minimum of 1.2ha (3.0acres);
 - ii. Maximum of 4.1ha (10acres); or
 - iii. A larger parcel size if needed to provide setback requirements regarding an existing residence, or the subject site is a FRAGMENTED PARCEL that in the opinion of the **Development Authority** is difficult to farm.

10.1.3.2 Setbacks

Unless otherwise referenced, the minimum setbacks are:

Yard – Front 41.2m (135.2ft) from road right-of-way

64.0m (210.0ft) from centre line of road Or a greater distance as specified by Alberta

Transportation

Yard – Interior Side 15.2m (50.0ft)

Yard – Exterior Side 41.2m (135.2ft) from road right-of-way

64.0m (210.0ft) from centre line of road
Or a greater distance as specified by Alberta

Transportation

Yard – Rear 15.2m (50.0ft)

- 10.1.3.3 **Subdivision** of new **panhandle/flag lots** shall only occur to subdivide an existing farmstead for **subdivision** where the proposed or balance of the lot will have **road access** that would otherwise be obstructed by natural features of the site, or for **subdivision** where allowing a **panhandle/flag lot** will reduce the impact on agricultural uses. A new **panhandle/flag lot** shall only be within the title property that is being subdivided.
- 10.1.3.4 A **development permit** is required for earthworks prior preparing a site for a residence prior to the installation of power, phone, private sewer system, water supply and landscaping.

10.2 Forestry (F)

10.2.1 **Purpose:** To provide for forestry related development within the *County's* Green Area.

10.2.2 Permitted and Discretionary Uses

Permitted	Discretionary
Accessory Building	Campground
Cabin	Community Pasture
Communication Tower	Emergency Services Facility
Dugout	Extensive Recreational Use
Forest Based Industry	Natural Resource Extraction
Government Service	Natural Resource Processing
Industrial Camp	Recreational Service, Outdoor
Public Utility	Rifle/Skeet Range
Shipping Container	Temporary/Portable Unit
Woodlot Management	

10.2.3 **Development Regulations**

10.2.3.1 Setbacks

Unless otherwise referenced, the minimum setbacks are:

Yard – Front 41.2m (135.2ft) from road right-of-way

64.0m (210.0ft) from centre line of road

Or a greater distance as specified by Alberta Transportation

Yard - Interior Side 15.2m (50.0ft)

Yard - Exterior Side 15.2m (50.0ft)

Yard – Rear 15.2m (50.0ft)

10.2.3.2 A *development permit* may be issued for *development* on Crown land subject to approval being obtained from the appropriate provincial ministry.

10.3 Country Residential (CR)(CRm)

10.3.1 **Purpose:** (1) To provide for the development of multi-lot country residences with single-detached dwellings.

(2) Parcels designated CRm may accommodate Manufactured Homes in addition to **Dwelling – Single Detached**.

10.3.2 **Permitted and Discretionary Uses**

i crimitica and Discretionary 0363	Ţ
Permitted	Discretionary
Accessory Building	Bed and Breakfast Business
Dwelling – Single Detached	Cottage
Home Based Business Minor	Day Care Facility
Private Garage	Day Care Home
Public Utility	Garden Suite
Shop – Personal	Home Based Business Medium
Tourist Home	Livestock
	Residential Sales Centre
	Secondary Suite
	Shop – Commercial
Parcels designated CRm have the	
following additional Permitted Uses	
Manufactured Home – Mobile	
Manufactured Home – Modular	

10.3.3 **Development Regulations**

10.3.3.1 Setbacks

Unless otherwise referenced, the minimum setbacks are:

Yard – Front 41.2m (135.2ft) from road right-of-way

64.0m (210.0ft) from centre line of road

Or a greater distance as specified by Alberta Transportation

15.2m (50.0ft) from internal subdivision road

Yard – Interior Side 7.6m (25.0ft)

Yard – Exterior Side 15.2m (50.0ft) on a corner lot or a site abutting an Agricultural

or Forestry district

Yard – Rear 15.2m (50.0ft) on a corner lot or a site **abutting** an Agricultural

or Forestry district

7.6m (25.0ft)

10.3.3.2 Lot Area

a) The minimum lot area is 1.2ha (3.0ac).

b) The maximum lot area is 2.0ha (5.0ac).

10.3.3.3 A Shop – Personal and a Shop – Commercial shall have a maximum building:

- a) Area of 223.0m² (2400.0ft²); and
 b) Height of 6.1m (20.0ft)
- 10.3.3.4 A *development permit* is required for earthworks prior preparing a site for a residence prior to the installation of power, phone, private sewer system, water supply and landscaping.



10.4 Country Residential 2(CR2)(CR2m)

10.4.1.1 **Purpose:**

(1) To provide for the development of multi-lot country residences with

single-detached dwellings.

(2) Parcels designated CRm may accommodate **Manufactured Homes** in addition to **Dwelling – Single Detached**.

10.4.2 Permitted and Discretionary Uses

Permitted	Discretionary
Accessory Building	Bed and Breakfast Business
Dwelling – Single Detached	Cottage
Home Based Business Minor	Day Care Facility
Private Garage	Day Care Home
Public Utility	Garden Suite
Shop – Personal	Home Based Business Medium
Tourist Home	Livestock
	Residential Sales Centre
	Secondary Suite
	Shop – Commercial
Parcels designated CRm have the	
following additional Permitted Uses	
Manufactured Home – Mobile	
Manufactured Home – Modular	

10.4.3 **Development Regulations**

10.4.3.1 Setbacks

Unless otherwise referenced, the minimum setbacks are:

Yard – Front 41.2m (135.2ft) from road right-of-way

64.0m (210.0ft) from centre line of road

Or a greater distance as specified by Alberta Transportation

15.2m (50.0ft) from internal **subdivision** road

Yard – Interior Side 4.6m (15.0ft)

Yard – Exterior Side 4.6m (15.0ft)

Yard – Rear 7.6m (25.0ft)

10.4.3.2 Lot Area

- c) The minimum lot area is 0.3ha (0.8ac).
- d) The maximum lot area is 0.6ha (1.5ac).

10.4.3.3 Principal Building Requirement

The minimum *principal building* size is 140m² (1500ft²).

- 10.4.3.4 A **Shop Personal** and a **Shop Commercial** shall have a maximum *building*:
 - c) Area of 223.0m² (2400.0ft²); and d) Height of 6.1m (20.0ft)
- 10.4.3.5 A *development permit* is required for earthworks prior preparing a site for a residence prior to the installation of power, phone, private sewer system, water supply and landscaping.



10.5 Country Recreational (CREC)

10.5.1 **Purpose:** To provide for the development of seasonal or permanent residential areas in Mackenzie County. All developments shall conform to a relevant **Area Structure Plan**. This district is specific to developments on lands within close proximity to significant natural features, lakes, and recreational developments.

10.5.2 Permitted and Discretionary Uses

i crimitica ana biocretichary coco	
Permitted	Discretionary
Accessory Building	
Cabin	
Dwelling – Single Detached	
Park Model	
Private Garage	
Public Utility	
Tourist Home	

10.5.3 **Development Regulations**

10.5.3.1 Density

- a) The maximum density is 1 recreational vehicle and 1 *dwelling unit/Park Model*; or 2 recreational vehicles per lot.
- b) The maximum lot coverage is 25%.

10.5.3.2 Lot Requirements

- a) The minimum lot width is 30.5m (100.0ft).
- b) The minimum lot depth is 45.7m (150.0ft).

10.5.3.3 Setbacks

Unless otherwise referenced, the minimum setbacks are:

Yard – Front 9.1m (30.0ft)

Yard – Interior Side 3.1m (10.0ft)

Yard – Exterior Side 3.1m (10.0ft)

Yard – Rear 3.1m (10.0ft)

- 10.5.3.4 The density of *development* (number of *lots* per hectare/acre) shall be in accordance with the provisions of the relevant *Area Structure Plan*.
- 10.5.3.5 The provision of access to each *lot* shall be as required by the *Development Authority* and developed in accordance with *County* standards.
- 10.5.3.6 A minimum of two (2) parking stalls is required for each lot, there shall be no allowance for on-street parking.

- 10.5.3.7 Each *lot* shall be landscaped as required by the *Development Authority* to ensure proper vegetation and tree coverage for appearance and drainage purposes. Approval shall be required by the *Development Authority* prior to the removal of trees and/or vegetation from any *lot*.
- 10.5.3.8 All *development* on a *lot* shall be of a style and appearance which is compatible with the natural qualities of the recreation area. The character and appearance of all *development* on each recreation *lot* shall be maintained to minimize any adverse impacts which may occur on *adjacent* recreation *lots* or the recreation area in general.
- 10.5.3.9 All water and sewage disposal must conform to the requirements of the relevant *Area Structure Plan* and Alberta Private Sewage Systems Standard of Practice 2015.
- 10.5.3.10 A *development permit* is required for earthworks prior to preparing a site for a residence prior to the installation of power, phone, private sewer system, water supply and landscaping.

10.6 Rural Industrial Light (RIL)

10.6.1 **Purpose:** To provide for light industrial uses, located outside of Hamlets, with limited outside storage areas that do not cause nuisances to *adjacent* land uses while offering a high quality of site aesthetics.

10.6.2 **Permitted and Discretionary Uses**

Permitted	Discretionary
Accessory Building	Automotive Equipment and Vehicle
· -	Services, Major
Agricultural Machinery Sales and Service	Bulk Fertilizer Storage and/or Sales
Agricultural Supply Depot	Bulk Fuel Storage and Distribution
Automotive Equipment and Vehicle	Cannabis Grower
Services, Minor	
Business Support Services	Crematorium
Commercial School, Industrial	Dwelling Unit
Contractor Services without Outdoor	Manufactured Home Sales and Service
Storage	
Dugout	Oilfield Service
Equipment Rental Facility	Oilfield Support Services
Government Service	Self-Storage 1
Industrial Use, General	Self-Storage 2
Public Utility	Service Station – Major
Veterinary Clinic	Service Station – Minor
	Shipping Container
	Signs

10.6.3 **Development Regulations**

10.6.3.1 Lot Size

The minimum lot size is 0.8ha (2.0 acres).

10.6.3.2 Floor Area

The minimum floor area is 92.9m2 (1000.0ft2).

10.6.3.3 Setbacks

Unless otherwise referenced, the minimum setbacks are:

Yard – Front 41.2m (135.2ft) from road right-of-way

64.0m (210.0ft) from centre line of road

Or a greater distance as specified by Alberta Transportation

15.2m (50.0ft) from internal subdivision road

Yard – Interior Side 15.2m (50.0ft)

Yard – Exterior Side 15.2m (50.0ft)

Yard – Rear 15.2m (50.0ft)

- 10.6.3.4 A 20.0m (65.6ft) vegetated *buffer/screening* strip shall be provided for all development *adjacent* to Highways 35, 88, 58 and 697.
- 10.6.3.5 A *tarp shelter* may be located within this *land use district* subject to the discretion of the *Development Authority*.



10.7 Rural Industrial General (RIG)

10.7.1 **Purpose:** To provide for heavy industrial uses on large land parcels, distant from residential uses, that utilize extensive outdoor storage areas and on-site operations are considered to be a nuisance to non-industrial and residential uses.

10.7.2 Permitted and Discretionary Uses

Termitted and Discretionary Uses	
Permitted	Discretionary
Accessory Building	Auction Facility
Agricultural Machinery Sales and Service	Bulk Fertilizer Storage and/or Sales
Agricultural Supply Depot	Bulk Fuel Storage and Distribution
Automotive Equipment and Vehicle	Enviro-Tank
Services, Major	
Automotive Equipment and Vehicle	Grain Elevator
Services, Minor	
Business Support Services	Industrial Use, Heavy
Commercial School, Industrial	Natural Resource Extraction
Contractor Services with Outdoor	Natural Resource Processing
Storage	
Contractor Services without Outdoor	Oilfield Service
Storage	
Crematorium	Self-Storage 2
Dugout	Shipping Container
Equipment Rental Facility	Signs
Government Service	Solar Farm
Industrial Use, General	Waste Management
Manufactured Home Sales and Service	Waste Transfer Station
Public Utility	
Salvage Yard	
Service Station – Major	

10.7.3 **Development Regulations**

10.7.3.1 Lot Size

The minimum lot size is 0.4ha (1.0 acres).

10.7.3.2 Floor Area

The minimum floor area is 92.9m² (1000.0ft²).

10.7.3.3 Setbacks

Unless otherwise referenced, the minimum setbacks are:

Yard – Front 41.2m (135.2ft) from road right-of-way

64.0m (210.0ft) from centre line of road

Or a greater distance as specified by Alberta Transportation

15.2m (50.0ft) from internal *subdivision* road

Yard – Interior Side 15.2m (50.0ft)

Yard – Exterior Side 15.2m (50.0ft)

Yard – Rear 15.2m (50.0ft)

- 10.7.3.4 A 20.0m (65.6ft) vegetated *buffer/screening* strip will be required for all development *adjacent* to Highways 35, 88, 58 and 697.
- 10.7.3.5 A *tarp shelter* may be located within this *land use district* subject to the discretion of the *Development Authority*.



10.8 Airport (AP)

10.8.1 **Purpose:** To provide for development immediately associated with an airport.

10.8.2 **Permitted and Discretionary Uses**

Permitted	Discretionary
Accessory Building	Automotive Equipment and Vehicle
	Services, Minor
Airport	Bulk Fuel Storage and Distribution
Enviro-Tank	Bus Depot
Public Utility	Communication Tower
	Dwelling – Emergency Services
	Restaurant
	Retail
	Service Station – Minor
	Tourist Information Facility

10.8.3 **Development Regulations**

10.8.3.1 Lot Area

The minimum and maximum lot area is at the discretion of the **Development Authority**.

10.8.3.2 Setbacks

Unless otherwise referenced, the minimum setbacks are:

Yard – Front 41.2m (135.2ft) from road right-of-way

64.0m (210.0ft) from centre line of road

Or a greater distance as specified by Alberta Transportation

15.2m (50.0ft) from internal *subdivision* road

All other Yards 1.52m (5.0ft)

- 10.8.3.3 The **Development Authority** may require greater setbacks than the minimum as decided on a case-by-case basis.
- 10.8.3.4 The maximum height for any use and development including all appurtenances and *temporary* construction equipment shall not penetrate the Approach/Departure Areas for each runway as established by each airport vicinity plan.
- 10.8.3.5 Uses and developments on airport property must comply with all other authorities, either federal, provincial or municipal, each jurisdictions Airport Vicinity Protection Area.
- 10.8.3.6 Uses, which would cause excessive discharge of toxic, noxious or other particulate matter into the atmosphere; radiation or interference by the use of electric or electronic equipment; fire and explosive hazards; lighting, and accumulation of any material or waste edible by, or attractive to birds, shall not be approved;

10.8.3.7 Approval of development shall be at the discretion of the **Development Authority**. The impact of the proposed development on the operations of the airport, and the impact of the airport operations on the proposed development shall be the primary considerations of the **Development Authority**.



10.9 Institutional (I)

10.9.1 **Purpose:** To provide for a variety of public and private uses that provide medical, public safety, religious and cultural services/amenities to the community.

10.9.2 Permitted and Discretionary Uses

remitted and discretionary oses	
Permitted	Discretionary
Accessory Building	Cemetery
Assisted Living	Exhibition Grounds
Day Care Facility	Funeral Home
Education Facility	Temporary/Portable Unit
Emergency Services Facility	Waste Management
Exhibition Facility	
Government Service	
Hospital	
Museum	
Park	
Place of Worship	
Public Utility	
Recreation Service, Indoor	
Recreation Service, Outdoor	
Tourist Information Facility	

10.9.3 **Development Regulations**

10.9.3.1 Lot Area

The minimum *lot* size and dimensions is at the discretion of the *Development Authority*.

10.9.3.2 Setbacks

Unless otherwise referenced, the minimum setbacks are:

Yard – Front 7.6m (25.0ft)

Yard – Exterior Side 3.0m (10.0ft)

Yard – Interior Side 1.5m (5.0ft)

Yard – Rear 3.0m (10.0ft)

1.5m (5.0ft) for underground utilities 2.4m (8.0ft) for overhead utilities

10.9.3.3 A **Place of Worship**, **Education Facility**, **Park**, **Day Care Facility** or other similar use shall not be located within 152.4m (500.0ft) of a Direct Control District.

10.10 Recreation 1 (REC1)

10.10.1 **Purpose:** To provide for general recreation uses on lands consisting of various natural features within rural and urban areas.

10.10.2 **Permitted and Discretionary Uses**

Permitted	Discretionary
Accessory Building	Campground
Exhibition Grounds	Exhibition Facility
Park	Extensive Recreational Use
Private Club	Museum
Public Utility	Recreation Service, Outdoor
Recreation Service, Indoor	Rifle/Skeet Range
Retail	

10.10.3 **Development Regulations**

10.10.3.1 Exterior finish is required to meet the specifications of the **Development Authority** giving consideration to the location and surroundings. Exterior finish may be required to be wood, metal, or similar siding, brick or stucco. The finish and appearance of **buildings** should complement other structures and natural site features to the satisfaction of the **Development Authority**.

10.11 Recreation 2 (REC2)

10.11.1 **Purpose:** To provide for general recreation uses on lands consisting of various natural features within rural and urban areas.

10.11.2 **Permitted and Discretionary Uses**

Permitted	Discretionary
Accessory Building	Campground
Park	Exhibition Facility
Public Utility	Exhibition Grounds
Recreation Service, Indoor	Extensive Recreational Use
	Museum
	Private Club
	Recreation Service, Outdoor
	Retail
	Rifle/Skeet Range
	Uses that require approval from the
	Alberta Gaming and Liquor Commission,
	with the exception of occasional licences
	not exceeding 72 hours

10.11.3 **Development Regulations**

10.11.3.1 Exterior finish is required to meet the specifications of the **Development Authority** giving consideration to the location and surroundings. Exterior finish may be required to be wood, metal, or similar siding, brick or stucco. The finish and appearance of **buildings** should complement other structures and natural site features to the satisfaction of the **Development Authority**.

10.12 Remote Recreation (RR)

10.12.1 **Purpose:** To provide for general recreational uses accessed through Crown land or waterbodies.

10.12.2 Permitted and Discretionary Uses

Permitted	Discretionary
Accessory Building	Cabin
Park	Extensive Recreational Use
Public Utility	

10.12.3 **Development Regulations**

10.12.3.1 Setbacks

 Yard - Front
 15.2m (50.0ft)

 Yard - Interior Side
 15.2m (50.0ft)

 Yard - Exterior Side
 15.2m (50.0ft)

 Yard - Rear
 15.2m (50.0ft)

- 10.12.3.2 A *development permit* may be issued for *development* on Crown land subject to approval being obtained from Alberta Environment and Parks.
- 10.12.3.3 For *developments* where the existing title or lease was historically obtained, the developer shall be exempted from the *County's* standard access requirements. Any newly titled lands or parcels that are not accessible will be required to construct a road and access to *County* standard.

10.13 Urban Fringe (UF)

10.13.1 **Purpose:** To protect future growth areas within and surrounding Hamlets through allowing for low intensity agricultural uses.

10.13.2 Permitted and Discretionary Uses

Permitted	Discretionary
Public Utility	Accessory Building
	Agriculture
	Bed and Breakfast Business
	Cemetery
	Communication Tower
	Dwelling – Single Detached
	Dwelling Unit
	Garden Suite
	Home Based Business Medium
	Home Based Business Minor
	Livestock
	Manufactured Home – Mobile
	Manufactured Home – Modular
	Place of Worship
	Private Garage
	Shop – Commercial
	Shop – Personal
	Temporary/Portable Unit
	Veterinary Clinic

10.13.3 Development Regulations

10.13.3.1 Density

- a) The maximum density for residential uses is 2 lots including the balance per unsubdivided quarter section.
- b) The maximum density for all other uses is at the discretion of the **Development Authority**.

10.13.3.2 Lot Area

- a) The minimum lot area for residential uses is 2.0ha (5.0ac).
- b) The minimum lot area for all other uses is at the discretion of the **Development Authority**.

10.13.3.3 Setbacks

Yard – Front 41.2m (135.2ft) from road right-of-way

64.0m (210.0ft) from centre line of road

Or a greater distance as specified by Alberta Transportation

15.2m (50.0ft) from internal subdivision road

Yard – Interior Side 7.6m (25.0ft)

Yard – Exterior Side Same as setback from Highway, Road or undeveloped Road allowance

Yard – Rear 15.2m (50.0ft)



10.14 Direct Control 1 (DC1)

10.14.1 **Purpose:** To allow *Council* to exercise specific direction and control over the use and development of land and *buildings* in particular areas of the *County*.

10.14.2 Permitted and Discretionary Uses

Permitted	Discretionary
Public Utility	Accessory Building
	Adult Entertainment Business
	Cannabis Grower
	Cannabis Retailer/Distributor
	Retail – Liquor
	Any other use and accessory use
	deemed necessary by Council
	Uses that require approval from the
	Alberta Gaming and Liquor Commission,
	with the exception of occasional licences
	not exceeding 72 hours

10.14.3 **Development Regulations**

- 10.14.3.1 In addition to the regulations contained in Sections 6-9, the following standards shall apply to every *development* in this *land use district*.
- 10.14.3.2 **Development** standards will be established at the discretion of **Council** having regard to the nature of the proposed land use and may include, but is not restricted to, the following: **Iot** and **floor area**, **development** setbacks, design, character and appearance of **buildings**, access and parking.
- 10.14.3.3 When making a decision on a **development permit** application, **Council** shall take into account the compatibility of the proposed land use with surrounding land uses and the character of the community.
- 10.14.3.4 A Direct Control District shall not be located within 152.4m (500.0ft) of a **Place Of Worship**, **Education Facility**, **Park**, **Day Care Facility**, or **Government Service** unless otherwise approved by **Council**.
- 10.14.3.5 There shall be no appeal allowed to the **Subdivision and Development Appeal Board** on decisions made by **Council** on application for proposed development on lands zoned Direct Control District.
- 10.14.3.6 All site requirements shall be at the discretion of *Council*, based upon a site plan which is submitted as part of a *development permit* application.
- 10.14.3.7 All *development* shall conform to the spirit and intent of the *Municipal Development Plan*.
- 10.14.3.8 **Council** may refer to other sections of this **Bylaw** to determine requirements for specific types of proposed land uses on property zoned under this **land use district**.

- 10.14.3.9 *Council* may decide on other requirements as are necessary, having regard to the nature of the proposed *development*.
- 10.14.3.10 *Council* shall approve all applications for principal uses on property zoned under this *land use district. Development* proposals for secondary or ancillary uses may be delegated to the *Development Authority* at *Council's* discretion.



10.15 Direct Control 2 (DC2)

10.15.1 **Purpose:** To allow *Council* to exercise specific direction and control over the use and development of land and *buildings* in particular areas of the *County*.

10.15.2 Permitted and Discretionary Uses

Permitted	Discretionary
Public Utility	Any other use and accessory use
	deemed necessary by Council

10.15.3 **Development Regulations**

- 10.15.3.1 In addition to the regulations contained in Section 6-9, the following standards shall apply to every *development* in this *land use district*.
- 10.15.3.2 **Development** standards will be established at the discretion of the **Municipal Planning Commission** having regard to the nature of the proposed land use and may include, but is not restricted to, the following: **lot** and **floor area**, **development** setbacks, design, character and appearance of **buildings**, access and parking.
- 10.15.3.3 When making a decision on a *development permit* application, the *Municipal Planning Commission* shall take into account the compatibility of the proposed land use with surrounding land uses and the character of the community.
- 10.15.3.4 There shall be no appeal allowed to the **Subdivision and Development Appeal Board** on decisions made by the **Municipal Planning Commission** on application for proposed development on lands zoned Direct Control District.
- 10.15.3.5 All site requirements shall be at the discretion of the *Municipal Planning Commission*, based upon a site plan which is submitted as part of a *development permit* application.
- 10.15.3.6 All *development* shall conform to the spirit and intent of the *Municipal Development Plan*.
- 10.15.3.7 The *Municipal Planning Commission* may refer to other sections of this *Bylaw* to determine requirements for specific types of proposed land uses on property zoned under this *land use district*.
- 10.15.3.8 The *Municipal Planning Commission* may decide on other requirements as are necessary, having regard to the nature of the proposed *development*.
- 10.15.3.9 The *Municipal Planning Commission* shall approve all applications for principal uses on property zoned under this *land use district*. *Development* proposals for secondary or ancillary uses may be delegated to the *Development Authority* at the discretion of the *Municipal Planning Commission*.

10.16 Hamlet Country Residential (H-CR)

10.16.1 **Purpose:** To provide for single-detached dwellings and associated uses on large serviced lots in the outermost areas of Hamlet boundary confines.

10.16.2 Permitted and Discretionary Uses

Permitted	Discretionary
Accessory Building	Bed and Breakfast Business
Dwelling – Single Detached	Day Care Home
Private Garage	Home Based Business - Minor
Public Utility	Manufactured Home – Mobile
Shop – Personal	Manufactured Home – Modular
	Residential Sales Centre
	Secondary Suite
	Tourist Home

10.16.3 **Development Regulations**

10.16.3.1 Lot Requirements

- a) The minimum lot area is 0.4ha (1.0ac).
- b) The maximum lot area is 1.0ha (2.5ac).

10.16.3.2 Setbacks

Unless otherwise referenced, the minimum setbacks are:

Yard – Front 41.2m (135.2ft) from road right-of-way

64.0m (210.0ft) from centre line of road

Or a greater distance as specified by Alberta Transportation

15.2m (50.0ft) from internal subdivision road

Yard – Interior Side 4.6m (15.0ft)

Yard – Exterior Side 4.6m (15.0ft)

Yard – Rear 7.6m (25.0ft)

- 10.16.3.3 Within the Hamlet Country Residential (HCR) district a **Shop Personal** shall have a maximum *building*:
 - a) Area of 223.0m² (2400.0ft²); and
 - b) Height of 6.1m (20.0 ft).

10.17 Hamlet Residential 1A (H-R1A)

10.17.1 **Purpose:** To provide for single-detached dwellings with attached garages in Hamlets.

10.17.2 Permitted and Discretionary Uses

Permitted	Discretionary
Accessory Building	Day Care Facility
Dwelling – Single Detached	Day Care Home
Private Garage	Dwelling – Group Home
Public Utility	Home Based Business - Minor
Secondary Suite	Residential Sales Centre
	Tourist Home

10.17.3 **Development Regulations**

10.17.3.1 Lot Requirements

- a) The minimum lot width is 16.8m (55.0ft).
- b) The minimum lot depth is 30.5m (100.0ft).

10.17.3.2 Setbacks

Unless otherwise referenced, the minimum setbacks are:

Yard – Front 7.6m (25.0ft)

Yard – Interior Side 1.5m (5.0ft)

Yard - Exterior Side 3.1m (10.0ft)

Yard – Rear 2.4m (8.0ft) with overhead utility servicing 1.5m (5.0ft) with underground utility servicing

10.17.3.3 Principal Building Requirement

The minimum *principal building* size is 140m² (1500ft²).

10.17.3.4 An attached **Private Garage** is mandatory for all dwellings in this **land use district**. The **Private Garage** may be required to be located on the same side as the **adjacent** properties **Private Garage** at the discretion of the **Development Authority**.

10.18 Hamlet Residential 1 (H-R1)

10.18.1 **Purpose:** To provide for single-detached dwellings, within all Hamlets, through a variety of *building* styles while considering medium density residential forms permitted context compatibility.

10.18.2 Permitted and Discretionary Uses

Permitted	Discretionary
Accessory Building	Bed and Breakfast Business
Dwelling – Single Detached	Day Care Facility
Manufactured Home – Mobile	Day Care Home
Manufactured Home – Modular	Dwelling – Duplex
Private Garage	Dwelling – Group Home
Public Utility	Dwelling – Multi-unit
Secondary Suite	Dwelling – Row
	Dwelling – Stacked Row Housing
	Home Based Business - Medium
	Home Based Business - Minor
	Residential Sales Centre
	Tourist Home

10.18.3 **Development Regulations**

10.18.3.1 Lot Requirements

- a) The minimum lot width is 16.8m (55.0ft).
- b) The minimum lot depth is 33.5m (110.0ft).

10.18.3.2 Setbacks

Unless otherwise referenced, the minimum setbacks are:

Yard – Front 7.6m (25.0ft)

Yard – Interior Side 1.5m (5.0ft)

Yard – Exterior Side 3.1m (10.0ft)

Yard – Rear 2.4m (8.0ft) with overhead utility servicing

1.5m (5.0ft) with underground utility servicing

10.19 Hamlet Residential 1B (H-R1B)

10.19.1 **Purpose:** To provide for single-detached dwellings with attached or detached garages in Hamlets while considering duplexes at appropriate locations.

10.19.2 Permitted and Discretionary Uses

Permitted	Discretionary
Accessory Building	Day Care Facility
Dwelling – Single Detached	Day Care Home
Private Garage	Dwelling – Duplex
Public Utility	Dwelling – Group Home
Secondary Suite	Home Based Business - Minor
	Residential Sales Centre
	Tourist Home

10.19.3 **Development Regulations**

10.19.3.1 Lot Requirements

- a) The minimum lot width is 16.8m (55.0ft).
- b) The minimum lot depth is 30.5m (100.0ft).

10.19.3.2 Setbacks

Unless otherwise referenced, the minimum setbacks are:

Yard – Front 7.6m (25.0ft)

Yard – Interior Side 1.5m (5.0ft)

Yard – Exterior Side 3.1m (10.0ft)

Yard – Rear 2.4m (8.0ft) with overhead utility servicing 1.5m (5.0ft) with underground utility servicing

10.19.3.3 For those residences constructed with a **Private Garage**, the **Private Garage** may be required to be located on the same side as the **adjacent** properties **Private Garage** at the discretion of the **Development Authority**.

10.20 Hamlet Residential 2 (H-R2)

10.20.1 **Purpose:** To provide for a mix of medium and high density residential forms within Hamlets.

10.20.2 Permitted and Discretionary Uses

Permitted	Discretionary
Accessory Building	Assisted Living
Dwelling – Apartment	Day Care Home
Dwelling – Duplex	Dwelling – Group Home
Dwelling – Row	Dwelling – Multi-unit
Dwelling – Stacked Row Housing	Dwelling – Single Detached
Public Utility	Home Based Business - Minor
	Private Garage
	Residential Sales Centre
	Secondary Suite
	Tourist Home

10.20.3 **Development Regulations**

10.20.3.1 Lot Requirements

- a) The minimum lot width is 16.8m (55.0ft).
- b) The minimum lot depth is 30.5m (100.0ft).

10.20.3.2 Setbacks

Unless otherwise referenced, the minimum setbacks are:

Yard – Front 4.5m (14.8ft)

Yard – Interior Side 1.5m (5.0ft)

Yard – Exterior Side 3.1m (10.0ft)

Yard – Rear 2.4m (8.0ft) with overhead utility servicing

1.5m (5.0ft) with underground utility servicing

10.20.3.3 All *development* shall provide:

- a) Provision and access to garbage storage;
- b) Lighting between **Dwelling Units**;
- c) Safe pedestrian access to and from the public sidewalk fronting the *building*; and
- d) Parking areas adjacent to streets must be paved.

10.21 Hamlet Residential 2A (H-R2A)

10.21.1 **Purpose:** To provide for entry-level dwellings to accommodate small lots within Hamlets.

10.21.2 Permitted and Discretionary Uses

Permitted	Discretionary
Accessory Building	Assisted Living
Dwelling – Duplex	Day Care Home
Dwelling – Single Detached	Dwelling – Group Home
Public Utility	Home Based Business - Minor
	Private Garage

10.21.3 **Development Regulations**

10.21.3.1 Lot Requirements

Single-detached

- a) The minimum lot width is 12m (39.4ft).
- b) The minimum lot depth is 30.5m (100.0ft).

Duplex

- a) The minimum lot width is 20.0m (65.62ft).
- b) The minimum lot depth is 30.5m (100.0ft).

10.21.3.2 Setbacks

Unless otherwise referenced, the minimum setbacks are:

Yard – Front 7.6m (25.0ft)

4.5m (14.8ft) if entire street is Hamlet Residential 2A (H-

R2A)

Yard – Interior Side 1.5m (5.0ft)

Yard - Exterior Side 3.1m (10.0ft)

Yard – Rear 2.4m (8.0ft) with overhead utility servicing

1.5m (5.0ft) with underground utility servicing

10.21.3.3 All *development* shall provide:

- a) Provision and access to garbage storage;
- b) Lighting between **Dwelling Units**;
- c) Safe pedestrian access to and from the public sidewalk fronting the *building*; and
- d) Parking areas *adjacent* to streets must be paved.

10.22 Manufactured Home Community (MHC)

10.22.1 Purpose: To provide for a residential area on a parcel of land consisting of multiple rental manufactured homes placed within individual stalls of land and connected to common servicing.

10.22.2 Permitted and Discretionary Uses

Permitted	Discretionary
Accessory Building	Day Care Home
Private Garage	Manufactured Home Community
Public Utility	Manufactured Home – Mobile
	Retail

10.22.3 **Development Regulations**

10.22.3.1 Lot Area

The minimum site area is 2.0ha (5 acres).

10.22.3.2 Density

The maximum density is 20 units per hectare (8 units per acre).

10.22.3.3 Lot Requirements

Single Wide

- a) The minimum lot area is 350m2 (3,767ft2).
- b) The minimum lot width is 11.5m (37.7ft).
- c) The minimum depth is 30.5m (100.0ft).

Double Wide

- a) The minimum lot area is 443m2 (4,768.0ft2).
- b) The minimum lot width is 14.5m (47.6ft).
- c) The minimum depth is 30.5m (100.0ft).

10.22.3.4 Setbacks

Unless otherwise referenced, the minimum setbacks are:

Yard – Front 4.6m (15.0ft) if **abutting** a public road right-of-way 3.7m (12.0ft) if **abutting** an internal road or parking area

Yard – Exterior Side 2.4m (8.0ft)

Yard – Interior Side 1.5m (5.0ft)

- 10.22.3.5 No *building* or structure other than a fence in a **Manufactured Home Community** shall be located within 4.6m (15.0ft) from the right-of-way of any public roadway *adjacent* to the **Manufactured Home Community**.
- 10.22.3.6 A common storage area of 18.6m² (200.0ft²) per **Manufactured Home** site within the community, separate from the **Manufactured Home** leased sites, may be

- required to be provided at the discretion of the *Municipal Planning Commission*, based on *lot* sizes, for the purpose of vehicles, *recreational vehicles*, watercraft, and other items that cannot be stored on the individual *Manufactured Home Community lots*.
- 10.22.3.7 A common storage area shall be enclosed or **screened** by trees, landscape features or fences or a combination thereof.
- 10.22.3.8 No vehicle over 1 tonne rating with exception to *recreational vehicles* shall be parked on a **Manufactured Home Community** *lot* or internal street for longer than is reasonably required to load or unload such vehicle.
- 10.22.3.9 Not more than one recreation vehicle or trailer may be parked on an individual **Manufactured Home Community** *lot*.
- 10.22.3.10 A minimum of ten percent (10%) of the gross **Manufactured Home Community** shall be set aside for common open space recreation area and no portion of any **Manufactured Home Community** *lot* shall be placed in this open space.
- 10.22.3.11 All areas on a **Manufactured Home Community** not developed by walkways, driveways or parking aprons shall be grassed and landscaped to the satisfaction of the **Development Authority**.
- 10.22.3.12 The perimeter of the **Manufactured Home Community** may require fencing or **screening** as specified in Section 7 of this **Bylaw**, satisfactory to the **Development Authority**.

10.23 Manufactured Home Subdivision (MHS)

10.23.1 **Purpose:** To provide for the development of larger, newer manufactured homes on subdivided lots in urban areas.

10.23.2 Permitted and Discretionary Uses

Permitted	Discretionary
Accessory Building	Dwelling – Single Detached
Manufactured Home – Mobile	Home Based Business - Minor
Manufactured Home – Modular	
Private Garage	
Public Utility	

10.23.3 **Development Regulations**

- 10.23.3.1 Lot Requirements
 - a) The minimum lot width is 16.8m (55.0ft).
 - b) The minimum depth is 33.5m (110.0ft).
- 10.23.3.2 Dwelling Size

The minimum dwelling size is 4.9m (16.0ft) wide and 18.3m (60.0ft) long.

10.23.3.3 Setbacks

Unless otherwise referenced, the minimum setbacks are:

Yard – Front 7.6m (25.0ft)

Yard – Exterior Side 3.1m (10.0ft)

Yard – Interior Side 1.5m (5.0ft)

Yard – Rear 2.4m (8.0ft) with overhead utility servicing 1.5m (5.0ft) with underground utility servicing

- 10.23.3.4 Manufactured home placement will be restricted to the right hand side of the *lot* when facing it from the street or at the discretion of the *Development Authority*.
- 10.23.3.5 All manufactured homes to be factory built with walls of pre-finished baked enamel aluminum siding, vinyl siding or the equivalent and peaked shingled roof, to the satisfaction of the *Development Authority*.
- 10.23.3.6 If manufactured homes are placed upon a **basement**, solid footings and concrete or wood block foundation wall, skirting or an approved equivalent is required so that the appearance, design and construction will complement the manufactured home. The undercarriage of the manufactured home shall be **screened** from view.

10.24 Hamlet Town Centre (H-TC)

10.24.1 **Purpose:** To provide for a cluster of complementary community commercial developments along a main street to create an engaging pedestrian friendly public realm.

10.24.2 Permitted and Discretionary Uses

Permitted	Discretionary
Accessory Building	Bus Depot
Business Support Services	Commercial School
Day Care Facility	Funeral Home
Dwelling – Apartment	Recreation Service, Indoor
Dwelling – Stacked Row Housing	Signs
Dwelling Unit	Tourist Home
Entertainment Establishment, Indoor	
Government Service	
Health Service	Discretionary within Fort Vermilion Use Overlay
Hotel/Motel	Bars and Neighbourhood Pubs
Museum	Cannabis Retailer/Distributor
Personal Service Establishment	Retail - Liquor
Place of Worship	
Private Club	
Professional, Financial, Office and	
Business Service	
Public Utility	
Restaurant	
Retail	
Tourist Information Facility	

10.24.3 **Development Regulations**

10.24.3.1 Lot Area

The lot area is at the discretion of the **Development Authority**.

10.24.3.2 Setbacks

Unless otherwise referenced, the minimum setbacks are:

Yard – Front Maximum 3.0m (9.8ft)

Yard – Interior Side 1.5m (5.0ft) if the site is **abutting** a residential **land use**

district.

Om if the site is abutting all other districts.

Minimum 3.0m (9.8ft) for one yard - interior side in order to

provide for access to rear parking

Yard – Exterior Side Maximum 3.0m (9.8ft)

Yard – Rear 3.1m (10.0ft)

- 10.24.3.3 Minimum Floor Area

 The minimum floor area is at the discretion of the *Development Authority*.
- 10.24.3.4 A Dwelling Apartment forming part of a commercial **building** and being situated on a floor other than the ground or **basement** floor may be allowed at the discretion of the **Development Authority**.

10.24.3.5 Parking

- a) Parking for all new development shall be provided to the rear of new buildings.
- b) Shared parking may be allowed at the discretion of the **Development Authority**.
- c) All pedestrian corridors within parking areas must be clearly delineated and consistent with the *adjacent* sidewalk in terms of material and dimension.
- d) Where interrupted by a driveway entrance off of the main street, sidewalk paving material shall continue over the driveway entrance for visual continuity and pedestrian safety, at the developer's expense.
- e) Hardy trees, shrubs and bioswale planting shall be integrated into the design of medium-sized parking lots (up to 12 vehicles) where stormwater management is a concern. Exact location and species of vegetation shall be outlined in the landscape plan submitted as part of a *development permit* application.
- f) **Adjacent** businesses shall be allowed to combine parking areas where the total combined parking is approximately twenty (20) or more spaces.

10.24.3.6 Building Facades

 a) Ground level display windows shall be designed to maximize visibility and natural light flow. Kickplates shall not exceed 0.9m (3.0ft) in height measured from grade as shown in Figure 24.

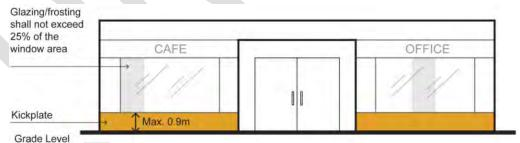


Figure 24. Building Façade Regulations

- b) Glazing and frosting shall not exceed 25 per cent of the surface area of a window. Where multiple glass panes are required, they shall be seamed together, to minimize visual interruption as shown in Figure 24.
- c) **Building** facades shall incorporate horizontal and vertical articulation in their design.

- d) For corner lots, the main *building* entrance shall be oriented toward the intersection.
- e) Doorway recession depths shall not exceed the depth required to accommodate outward swinging doors as shown in Figure 25.



Figure 25. Doorway Recession Regulations

- f) Architectural projections (such as awning and lighting) shall not exceed the width of the sidewalk, measured from the property line.
- g) Additional architectural design elements shall be in accordance with the "Storefront Guideline for Large Retail" section of the *County's* "Economic Development Strategy and Streetscape Design" document, at the discretion of the *Development Authority*.
- 10.24.3.7 In addition to complying with the following site design and architectural control regulations, *development permit* applications shall be accompanied by a description of how the applicable site and *building* design elements as contained within the "Site Guideline" and "Architecture Guideline" sections of the *County's* "Economic Development Strategy and Streetscape Design" document have been considered. The level to which the applicant is deemed to have met these guidelines is at the discretion of the *Development Authority*.
- 10.24.3.8 Commercial development proposed within the Fort Vermilion Heritage Frontage Control area should incorporate design elements that reflect the historic architectural character of Fort Vermilion and encourage high quality public realm and pedestrian connectivity.
- 10.24.3.9 All new *building* and site designs fronting 50th Street or River Road in Fort Vermilion should emphasize a pedestrian friendly environment which must include windows and doors that face the street on ground floor walls.

10.24.3.10 Landscaping/Hardscaping

- a) Tree planting and landscaping shall extend from the street frontage to surround the perimeter of the parking lot, to provide increased greenery and SCREENING. Location, spacing and species type shall be to the satisfaction of the **Development Authority**.
- b) A landscaping plan shall be submitted as part of a *development permit* application.
- c) Consistent hard surfacing material shall be extended from the public sidewalk to the front of the *building* facade to maintain downtown visual identity.

10.24.3.11 Signage

- a) On-street portable letter signs shall not be permitted. Pedestrian oriented signages, such as sandwich boards are permitted.
- b) Storefront sign boxes shall be no shorter than 0.9m (3.0ft) in height, and located above the *grade* level entrance.
- c) Projecting signs, as shown in Figure 26, shall:
 - i. Not project more than 1.5m (4.9ft) from the façade; and
 - ii. Have a minimum clearance of 2.5m (8.2ft) with a maximum area of 0.9m2 (9.7ft2).
- d) Fascia signs shall no project more than 0.15m (.5ft) from the façade.
- e) All signs in this *land use district* located along 100 Street in La Crete shall have a minimum setback of 7.0m (23.0ft) and a maximum setback of 10.0m (33.0ft) from the curb along 100 Street.

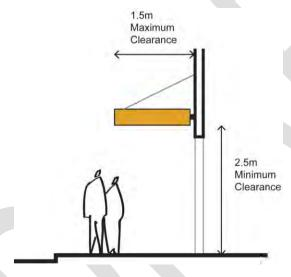


Figure 26. Projected Sign Regulation

10.25 Hamlet Commercial Centre (H-CC)

10.25.1 **Purpose:** To provide for a cluster of complementary community commercial developments along a main street to create an engaging pedestrian friendly public realm allowing for some automotive uses.

10.25.2 **Permitted and Discretionary Uses**

Permitted	Discretionary
Accessory Building	Automotive Equipment and Vehicle
, ,	Services, Minor
Business Support Services	Automotive Sales and Rental
Day Care Facility	Bus Depot
Dwelling - Apartment	Commercial School
Dwelling Unit	Funeral Home
Entertainment Establishment, Indoor	Recreation Service, Indoor
Government Service	Retail Garden Centre
Health Service	Service Station – Minor
Hotel/Motel	Signs
Museum	Tourist Home
Personal Service Establishment	
Place of Worship	
Private Club	
Professional, Financial, Office and	Discretionary within Fort Vermilion
Business Service	Use Overlay
Public Utility	Bars and Neighbourhood Pubs
Restaurant	Cannabis Retailer/Distributor
Retail	Retail - Liquor
Tourist Information Facility	

10.25.3 **Development Regulations**

10.25.3.1 Setbacks

Unless otherwise referenced, the minimum setbacks are:

Yard – Front Minimum 3.0m (9.8ft) Maximum 5.0m (16.4ft)

Yard – Interior Side 1.5m (5.0ft) if the site is abutting a residential land use

district.

Om if the site is **abutting** all other districts.

Yard – Exterior Side Minimum 3.0m (9.8ft)

Maximum 5.0m (16.4ft)

Yard – Rear 3.1m (10.0ft)

10.25.3.2 Minimum Floor Area

The minimum floor area is at the discretion of the *Development Authority*.

- 10.25.3.3 A Dwelling Apartment forming part of a commercial *building* and being situated on a floor other than the ground or *basement* floor may be allowed at the discretion of the *Development Authority*.
- 10.25.3.4 In addition to complying with the following site design and architectural control regulations, *development permit* applications shall be accompanied by a description of how the applicable site and *building* design elements as contained within the "Site Guideline" and "Architecture Guideline" sections of the *County's* "Economic Development Strategy and Streetscape Design" document have been considered. The level to which the applicant is deemed to have met these guidelines is at the discretion of the *Development Authority*.
- 10.25.3.5 Commercial development proposed within the Fort Vermilion Heritage Frontage Control area should incorporate design elements that reflect the historic architectural character of Fort Vermilion and encourage high quality public realm and pedestrian connectivity.
- 10.25.3.6 All new *building* and site designs fronting 50th Street or River Road in Fort Vermilion should emphasize a pedestrian friendly environment which must include windows and doors that face the street on ground floor walls.

10.25.3.7 Landscaping/Hardscaping

- a) Tree planting and landscaping shall extend from the street frontage to surround the perimeter of the parking lot, to provide increased greenery and SCREENING. Location, spacing and species type shall be to the satisfaction of the **Development Authority**.
- b) A landscaping plan shall be submitted as part of a *development permit* application.
- c) Consistent hard surfacing material shall be extended from the public sidewalk to the front of the *building* façade to maintain downtown visual identity.

10.25.3.8 Parking

- a) Parking for all new development shall be provided to the rear of new buildings.
- b) Shared parking may be allowed at the discretion of the **Development Authority**.
- c) All pedestrian corridors within parking areas must be clearly delineated and consistent with the *adjacent* sidewalk in terms of material and dimension.
- d) Where interrupted by a driveway entrance off of the main street, sidewalk paving material shall continue over the driveway entrance for visual continuity and pedestrian safety, at the developer's expense.
- e) Hardy trees, shrubs and bioswale planting shall be integrated into the design of medium-sized parking lots (up to 12 vehicles) where stormwater management is a concern. Exact location and species of vegetation shall be outlined in the landscape plan submitted as part of a *development permit* application.

f) **Adjacent** businesses shall be allowed to combine parking areas where the total combined parking is approximately twenty (20) or more spaces.

10.25.3.9 Building Facades

- a) Ground level display windows shall be designed to maximize visibility and natural light flow. Kickplates shall not exceed 0.9m (3.0ft) in height measured from grade as shown in Figure 24.
- b) Glazing and frosting shall not exceed 25 per cent of the surface area of a window. Where multiple glass panes are required, they shall be seamed together, to minimize visual interruption as shown in Figure 24.
- c) **Building** facades shall incorporate horizontal and vertical articulation in their design.
- d) Doorway recession depths shall not exceed the depth required to accommodate outward swinging doors as shown in Figure 25.
- e) Architectural projections (such as awning and lighting) shall not exceed the width of the sidewalk, measured from the property line.
- f) Additional architectural design elements shall be in accordance with the "Storefront Guideline for Large Retail" section of the *County's* "Economic Development Strategy and Streetscape Design" document, at the discretion of the *Development Authority*.

10.25.3.10 Signs

All signs in this *land use district* located along 100 Street in La Crete shall have a minimum setback of 7.0m (23.0ft) and a maximum setback of 10.0m (33.0ft) from the curb along 100 Street.

10.26 Hamlet Highway Commercial (H-HC)

10.26.1 **Purpose:** To provide for a variety of service commercial uses along major roads to serve the traveling and local public.

10.26.2 Permitted and Discretionary Uses

Permitted and Discretionary Uses	
Permitted	Discretionary
Accessory Building	Agricultural Machinery Sales and Service
Automotive Equipment and Vehicle	Agricultural Supply Depot
Services, Minor	
Automotive Sales and Rental	Automotive Equipment and Vehicle
	Services, Major
Building Supply Centre	Bulk Fuel Storage and Distribution
Business Support Services	Bus Depot
Commercial School	Entertainment Establishment, Indoor
Health Service	Equipment Rental Facility
Hotel/Motel	Funeral Home
Public Utility	Place of Worship
Recreation Service, Indoor	Professional, Financial, Office and
	Business Service
Restaurant	Recreation Service, Outdoor
Retail	Retail Garden Centre
Service Station – Minor	Service Station – Major
	Signs
	Veterinary Clinic
	Discretionary within Fort Vermilion
	Use Overlay
	Bars and Neighbourhood Pubs

10.26.3 **Development Regulations**

10.26.3.1 Lot Area

The lot area is at the discretion of the **Development Authority**.

10.26.3.2 Setbacks

Unless otherwise referenced, the minimum setbacks are:

Yard – Front Right-of-way 41.2m (135.0ft)

Centre line 64.0m (210.0ft)

Internal subdivision road 9.1m (30.0ft)

Or a greater distance as specified by Alberta Transportation

Yard - Exterior Side 9.1m (30.0ft)

Yard – Interior Side 3.1m (10.0ft)

Yard – Rear 3.1m (10.0ft)

10.26.3.3 Parking

- a) Parking for all new development shall be provided to the side and rear of new commercial *buildings*.
- b) Shared parking may be allowed at the discretion of the **Development Authority**.
- c) All pedestrian corridors within parking areas must be clearly delineated and consistent with the *adjacent* sidewalk in terms of material and dimension.

10.26.3.4 Building Facades

- a) **Building** facades shall incorporate horizontal and vertical articulation in their design.
- b) Doorway recession depths shall not exceed the depth required to accommodate outward swinging doors as shown in Figure 25.
- c) Additional architectural design elements shall be in accordance with the "Storefront Guideline for Large Retail" section of the *County's* "Economic Development Strategy and Streetscape Design" document, at the discretion of the *Development Authority*.
- 10.26.3.5 In addition to complying with the following site design and architectural control regulations, *development permit* applications shall be accompanied by a description of how the applicable site and *building* design elements as contained within the "Site Guideline" and "Architecture Guideline" sections of the *County's* "Economic Development Strategy and Streetscape Design" document have been considered. The level to which the applicant is deemed to have met these guidelines is at the discretion of the *Development Authority*.

10.27 Hamlet Light Industrial (H-LI)

10.27.1 **Purpose:** To provide for the grouping of light industrial and associated commercial uses, which do not cause nuisances to surrounding land uses.

10.27.2 Permitted and Discretionary Uses

Permitted	Discretionary
Accessory Building	Automotive Equipment and Vehicle
	Services, Major
Agricultural Machinery Sales and Service	Bulk Fuel Storage and Distribution
Agricultural Supply Depot	Contractor Services with Outdoor
	Storage
Automotive Equipment and Vehicle	Dugout
Services, Minor	
Building Supply Centre	Manufactured Home Sales and Service
Business Support Services	Restaurant
Commercial School, Industrial	Retail
Contractor Services without Outdoor	Service Station – Major
Storage	
Equipment Rental Facility	Signs
Industrial Use, General	
Public Utility	
Recycling Depot	
Self-Storage 1	
Self-Storage 2	
Service Station – Minor	
Shipping Container	
Shop – Commercial	
Veterinary Clinic	

10.27.3 **Development Regulations**

10.27.3.1 Lot Coverage

The maximum density is at the discretion of the **Development Authority**.

10.27.3.2 Setbacks

Unless otherwise referenced, the minimum setbacks are:

Yard – Front 9.1m (30.0ft)

Yard – Exterior Side At the discretion of the **Development Authority**.

Yard – Interior Side At the discretion of the **Development Authority**.

Yard – Rear 3.1m (10.0ft)

- 10.27.3.3 A *tarp shelter* may be located within this *land use district* subject to the discretion of the *Development Authority*.
- 10.27.3.4 **Restaurant** and **Retail** uses shall be limited to 93.0m² (1000.0ft²) in area.

10.28 Hamlet – Heavy Industrial (H-HI)

10.28.1 **Purpose:** To provide for heavy industrial uses, within Hamlets, *adjacent* to land uses that will not be negatively impacted by associated nuisances.

10.28.2 Permitted and Discretionary Uses

i crinicied and Discretionary Oses	
Permitted	Discretionary
Accessory Building	Bulk Fertilizer Storage and/or Sales
Agricultural Machinery Sales and Service	Bulk Fuel Storage and Distribution
Agricultural Supply Depot	Business Support Services
Automotive Equipment and Vehicle Services, Major	Enviro-Tank
Automotive Equipment and Vehicle Services, Minor	Grain Elevator
Contractor Services with Outdoor	Industrial Use, Heavy
Storage	
Contractor Services without Outdoor	Oilfield Service
Storage	
Dugout	Recycling Depot
Equipment Rental Facility	Salvage Yard
Industrial Use, General	Shipping Container
Public Utility	Signs
Self-Storage 2	Waste Management
Service Station – Major	
Service Station – Minor	
Shop – Commercial	

10.28.3 **Development Regulations**

10.28.3.1 Lot Coverage

The maximum density is at the discretion of the **Development Authority**.

10.28.3.2 Setbacks

Unless otherwise referenced, the minimum setbacks are:

Yard – Front 9.1m (30.0ft)

20.0m (65.6ft) adjacent to Highway 88

Yard – Exterior Side At the discretion of the **Development Authority**.

Yard – Interior Side At the discretion of the **Development Authority**.

Yard – Rear 3.1m (10.0ft)

- 10.28.3.3 A 20.0m (65.6ft) front landscaping *buffer/screening* shall be required for all *development adjacent* to Highway 88.
- 10.28.3.4 Heavy industrial uses shall not be developed within 150.0m (492.1ft) of a residential district.

10.28.3.5 A *tarp shelter* may be located within this *land use district* subject to the discretion of the *Development Authority*.



10.29 Zama City Mixed Use (Z-MU)

10.29.1 **Purpose:** To provide for a variety of commercial, industrial and associated secondary residential units within central Zama City.

10.29.2 Permitted and Discretionary Uses

Permitted	Discretionary
Accessory Building	Apiary
Automotive Equipment and Vehicle	Bars and Neighbourhood Pubs
Services, Minor	
Automotive Equipment and Vehicle	Bulk Fertilizer Storage and/or Sales
Services, Major	
Automotive Sales and Rental	Bulk Fuel Storage and Distribution
Commercial School	Cannabis Retailer/Distributor
Commercial School, Industrial	Dwelling Unit
Contractor Services with Outdoor	Enviro-Tank
Storage	
Contractor Services without Outdoor	Grain Elevator
Storage	
Entertainment Establishment, Indoor	Industrial Camp
Equipment Rental Facility	Natural Resource Processing
Government Service	Recreation Service, Outdoor
Health Service	Recycling Depot
Hotel/Motel	Salvage Yard
Home Based Business Medium	Self-Storage 1
Home Based Business Minor	Self-Storage 2
Industrial Use, General	Signs
Industrial Use, Heavy	Veterinary Clinic
Manufactured Home – Mobile	Waste Management
Manufactured Home – Modular	
Oilfield Service	
Personal Service Establishment	
Place of Worship	
Pressure Vessel Storage	
Private Club	
Private Garage	
Professional, Financial, Office and	
Business Service	
Public Utility	
Recycling Depot	
Restaurant	
Retail	
Retail – Liquor	
Service Station – Major	
Service Station – Minor	
Shipping Container	
Shop – Commercial	

10.29.3 **Development Regulations**

10.29.3.1 Lot Coverage

The maximum density is at the discretion of the *Development Authority*.

10.29.3.2 Setbacks

Unless otherwise referenced, the minimum setbacks are:

Yard – Front 9.1m (30.0ft)

Yard – Exterior Side 3.1m (10.0ft)

Yard – Interior Side At the discretion of the **Development Authority**.

Yard – Rear 3.1m (10.0ft)

- 10.29.3.3 New development along Tower Road shall provide a 3.0m (9.8ft) landscaped *buffer/screening* along the Tower Road Lot boundary.
- 10.29.3.4 All new *subdivision* and *development* shall provide a landscaped *buffer/screening* of not less than 10.0m (35.8ft) depth along the common boundary of an interface with a residential or commercial district.
- 10.29.3.5 A *tarp shelter* may be located within this *land use district* subject to the discretion of the *Development Authority*.

10.30 Zama City Residential-Business (Z-RB)

10.30.1 **Purpose:** To provide for various residential uses and associated non-nuisance Home Based Businesses within the hamlet of Zama City.

10.30.2 Permitted and Discretionary Uses

Permitted	Discretionary
Accessory Building	Apiary
Dwelling – Duplex	Bed and Breakfast Business
Dwelling – Single Detached	Day Care Home
Home Based Business Medium	Dwelling – Row
Home Based Business Minor	Dwelling – Stacked Row Housing
Manufactured Home – Mobile	Dwelling Unit
Manufactured Home – Modular	Garden Suite
Personal Service Establishment	Industrial Camp
Pace of Worship	Oil Field Service
Private Garage	Residential Sales Centre
Public Utility	Secondary Suite
Shop – Commercial	Tourist Home
Shop – Personal	

10.30.3 **Development Regulations**

10.30.3.1 Minimum Lot Dimensions

- a) The minimum lot width is 22.0m (72.0ft).
- b) The minimum lot depth is 33.5m (110.0ft).

10.30.3.2 Setbacks

Unless otherwise referenced, the minimum setbacks are:

Yard - Front 7.6m (25.0ft)

Yard - Exterior Side 3.1m (10.0ft)

Yard - Interior Side 1.5m (5.0ft)

Yard - Rear 2.4m (8.0ft) with overhead utility servicing

1.5m (5.0ft) with underground utility servicing

20.0m (66.0ft) from an industrial or commercial district

10.30.3.3 Commercial or Industrial land uses shall not:

- a) Include storage of bulk chemicals greater than 500 litres; or
- b) Involve the on-site use of vehicles primarily associated with the transportation of hazardous chemicals.
- 10.30.3.4 All outdoor storage and parking for commercial or industrial purposes shall be **screened** to the satisfaction of the **Development Authority**.

Existing Bylaw	Summary of changes
All SIGNS shall be considered a DISCRETIONARY USE in all LAND USE DISTRICTS.	Deleted this rule, added signs as a discretionary use to all districts.
No SIGNS shall be erected on or affixed to private and / or public property without the prior consent of the property owner.	Deleted – All development permits require authorization from the land owner. This makes this regulation redundant.
The Development Authority shall attach, as conditions of the DEVELOPMENT PERMIT approval, those conditions he / she feels are necessary to resolve any DEVELOPMENT concerns or issues as identified in Subsection 8.53.7.	Deleted – Redundant, the Development Authority may attach conditions to any discretionary permit.
The quality, aesthetic character and finishing of SIGN construction shall be to the satisfaction of the Development Authority.	Combined this with another section in signs.
Access and Drainage Regulations	Stripped out all access regulations under access and drainage. This is either already stipulated in the Subdivision and Development Regulations or the General Municipal Improvement Standards. Conditions of subdivision approval is a better method for regulating the access than in the land use bylaw. Specific access location to a parcel can also be controlled through the development permit process.
Accessory Building	Added a regulation about roof drainage. Adjusted the front yard rule for accessory buildings to allow non-residential districts to have them in the front yard if approved by the development authority.
Apiary	Moved the Apiary discretionary use rule if it is near a school to the Agricultural district where it applies.
Bathroom Facilities	Removed this section from the bylaw since the building code is the enforcement tool.
Swimming Pools	Included hot tubs in title. Adjusted rule (a) to state the pool and hot tub is not permitted within a sloped area, rather than not permitted on a property that may have slopes that exceed 15%. For a large property there may be areas to located a pool away from the slopes.
Cottage	Deleted the size regulations. If required can add them into the CREC district.

Crown Land Transferred to Private	Deleted this regulation because it will
Ownership	contravene the new bylaw mapping. A land use
Ownership	application or County initiated amendment
	should be required to change the land use
	district on the parcel.
Dangerous Goods	Adjusted the regulation to prohibit the storage of
	dangerous goods in a residential district and
	within 100m of a residential district.
Engineering Guidelines	Deleted, this should be contained outside of the bylaw.
Lot Area	Deleted – redundant to other sections of the
	bylaw.
Sour Gas Facilities and Oil and Gas Wells	Combined these two regulations into one.
	Stripped this regulation down to "A
	development in proximity to sour gas facilities
	and oil and gas wells must be in accordance
	with the Subdivision and Development
	Regulation." If the regulation or setbacks
	change from the Province, then the bylaw won't
	need amended to conform.
Waste Management Setbacks	Stripped this down to "A <i>development</i> in
	proximity to landfills and waste sites must be in
	accordance with the Subdivision and
	Development Regulation." If the regulation or
	setbacks change from the Province, then the
	bylaw won't require an amendment to conform.
Roads and Highways	Deleted, this should be contained outside the
Trouble and ringimary	bylaw if needed.
Zoning Overlay for 100 Street in La Crete	Moved this rule to be part of the Signs section.
Unsightly Properties	Deleted – this should only be handled through
Onoighty i ropertios	the County's Unsightly Premises Bylaw. If it is a
	development permit issue, this issue is covered
	by the permanent conditions put on a
	development permit.
Monufactura Hama	
Manufacture Home	Blended the Manufactured Home regulations
	from land use districts with the general
	regulations. Added "A permanent foundation
	consisting of a basement , crawl space, or slab
Duilding Mayod In	on <i>grade</i> ." is required.
Building – Moved In	Deleted – the majority of these rules are
	process related and should belong outside of
	the bylaw. Of the regulations that are not
	process related, many are covered by other
<u> </u>	regulations.
Businesses – Farm Subsidiary	Deleted – this use has been folded into the
	Agriculture – Intensive 1 use and can be
	regulated through development permit
	conditions if needed.
Environmental Audits and Assessments	Deleted – this is all process related and should
	not be contained within the bylaw.

Environmentally Sensitive Lands	Part of these regulations should be contained
Environmentally Sensitive Lands	within the MDP and Area Structure Plans as
	policy, other portions are process related and
	1
Casandami Civitas	should not be contained within the bylaw. Combined this with the Garden Suite
Secondary Suites	
	regulations. Deleted the first regulation as this is
	not required.
	Added a Secondary Suite must have a direct
	access to the outside.
Compliance Certificates	This section should be housed as a process
Application for Development Depart	outside of the bylaw.
Application for Development Permit	Some of the process requirements could be
	held outside the bylaw and this section could
	then be shortened.
Referrals	Deleted most of the referrals section regarding
	getting input from other departments or
	agencies. This is not necessary to state in the
	bylaw.
	The regulation about referring applications to
	other development authorities should be in the
	terms of reference for those development
	authorities, and preferably not in the bylaw.
Setbacks from Railway	Streamlined the setback from the right-of-way
	rules.
	Removed sections that are administrative
	related.
Apiary	Deleted these regulations, the Development
	Authority has the power written in the
	regulations without them written in the bylaw.
Animals	Added a specific Zama animal subsection.
Dwelling Multi-Family	Deleted these regulations, they are covered by
	other regulations or existing powers of the
	Development Authority.
Flood Prone Lands	Revised regulations to be current with new
	Provincial flood work. Deleted Administration
	portions of the regulation.
Private Garages	Adjusted the regulation to allow more than one
3.1	garage if outside of the hamlet residential
	districts.
Recreational Uses	Deleted the Administrative components of this
	regulation. Unless there is a persistent problem
	currently in the County about permanent
	dwelling units in the recreational lodges, I would
	recommend deleting this regulation.
Fences	Deleted the rule requiring a side yard fence to
. 5.1555	be 1.2m. In many places a side yard fence if not
	within the front yard can be the same height as
	the back. Adjusted the diagram to match.
Owner/Operator Business	Deleted this regulation, with the merging of
Owner/Operator Dusiness	Zama City districts this should address the need
	Zama Ony districts this should address the fieed

	to have this as a defined use. The only other district that used this definition is Agricultural. It would be better to add the uses owner/operator businesses were conducting or adjust the Home Based Business regulations.
Home Based Businesses	Combined the medium and minor into one regulation about both types of home based businesses. Streamlined and made rules consistent.
Public Utility Buildings and Easements	Added Public Utility as a permitted use to all districts. Combined the right-of-way regulation with the Easements/Right-of-Ways regulations. Deleted the regulations stating development must comply with setbacks since this is already implied with the land use bylaw rules.
Shipping Containers	Combined Residential and Storage Regulations under one Shipping Container section. Removed the exterior finish regulation, it seems counter intuitive to allow shipping containers on residential lots and then require a similar exterior finish to the principal building.

Agriculture, Intensive 2	Deleted Agriculture, Intensive 2 use due to redundancy
Zama Districts	Combined Zama Industrial and Mixed Use together. Combined Zama Residential and Residential Business as a result of engagement.
Assisted Living Facility	Adjusted the Assisted Living definition to include within or outside of a facility.
Campgrounds	Adjusted the Campground definition wording to make cabins and small retail at the discretion of the Development Authority.
Manufactured Home Communities	Moved Manufactured Home Community and Manufactured Home – Mobile to discretionary.
H-R1A Setback	Suggest having the 25ft front setback written as a minimum instead of a required to provide some flexibility without requiring relaxations.
H-R1A Minimum Building Size	Added minimum building requirement to H-R1A of 1500ft ² .
Rural Subdivision Buffer	Added rural residential subdivisions may require a buffer/screening under the landscaping regulations.
REC2	Added two Recreation districts back into the bylaw.

Remote Residential	Suggest using the Agricultural or Country Residential Districts instead of creating a new
	district if possible. For new subdivisions and parcels would suggest changing the access
	standards for this area of the County instead of creating a new district.

Existing Bylaw	Summary of changes
Additional Rules	Moved the overlapping rules common in all districts to a general
	rules section applicable to all districts.
Α	Adjusted the wording of the subdivision rules to clarify a three
	parcel subdivision can only be for residential dwellings; Added
	Government Service as use; Added a development regulation to
	replace Yard Site Development.
RCR1 and RCR3	Combined these two districts into one, manufactured home is the
	main difference between the two; Propose to a new method of
	allowing manufactured home by adding permitted the letter 'm' is
	applied to the district on the mapping, otherwise it would just be
	RCR; Added a development regulation to replace Yard Site
	Development.
CREC	Replaced Cottage with Dwelling – Single Detached; Added a
	development regulation to replace Yard Site Development.
RIL	Deleted Oil Field Support Services, it was not a defined use;
	Moved Automotive Equipment and Vehicle Services, Minor and
	Dugout to permitted; Deleted Vehicle Wash, it was not a defined
	use and a Service Station – Minor or Major could be used
	instead; Added Government Service.
RIG	Added Commercial School, Industrial and Contractor Services
	without Outdoor Storage, and Industrial Use, General as
	permitted uses; Deleted Vehicle Wash, it was not a defined use
	and a Service Station – Minor or Major could be used instead;
	Deleted Auto Salvage, it was not a defined use and Salvage
	Yard can be used; Added Waste Transfer Station as a
	discretionary use. Added Government Service.
1	Replaced Fire Hall or Facility with Emergency Services Facility
	use.
REC2	Combined REC2 into REC1, almost identical districts with the
	difference being the same uses listed differently as permitted and
	discretionary between the two districts.
RR	Is this District in use? If not, recommend deleting it.
UF	Added Agriculture, Intensive 2 as a discretionary use;
MHC	Deleted Recreational Center or Lodge, it was not a defined use,
	would fit under Accessory Building use; Moved Private Garage to
	permitted;
LC-TC	Redesigned the district to Hamlet – Town Centre that can be
	used in La Crete and Fort Vermilion; Bars and Neighbourhood
	Pubs, Cannabis Retailer/Distributor and Retail – Liquor are listed
	as discretionary within a Fort Vermilion use overlay; Added
	Dwelling -Stacked Row Housing as a permitted use; Made the
	requirement to provide parking at the rear or side mandatory,
	discretion can be used to relax this if desired; Development
10110	Regulations were adjusted to accommodate FV and LC.
LC-MS and FV-CC	Combined the two districts into one new Hamlet – Commercial
	Centre district; Deleted Manufactured Home as a use in this
	district; Bars and Neighbourhood Pubs, Cannabis
	Retailer/Distributor and Retail – Liquor are listed as discretionary
	within a Fort Vermilion use overlay; Moved Hotel/Motel to

	permitted; Added Automotive Equipment and Vehicle Services, Minor as discretionary; Development Regulations were adjusted to accommodate FV and LC.
LC-HC and FV-HC	Combined the two districts into one new Hamlet – Highway Commercial district; Automotive Equipment and Vehicle Services, Major is listed as discretionary; Equipment Rental Facility is listed as discretionary; Bars and Neighbourhood Pubs will be a discretionary use allowed within a Fort Vermilion use overlay; Made the requirement to provide parking at the rear or side mandatory, discretion can be used to relax this if desired.
LC-LI and FV-LI	Combined the two districts into one new Hamlet – Light Industrial district; Added Self-Storage uses as permitted; Added retail and restaurant as discretionary uses; Limited the size of retail and restaurant in the district to 93m² (1000ft²), these uses should be providing services for the employees working in the industrial area.
LC-HI and FV-HI	Combined the two districts into one new Hamlet – Heavy Industrial district; Moved Automotive Equipment and Vehicle Services, Major to permitted; Added Contractor Services without Outdoor Storage as a permitted use; Moved Self-Storage 2 and Service Station uses to permitted; Deleted Concrete Products, it was not a defined use; Added a 20m front yard setback adjacent to Hwy 88 to coincide with the 20m landscape area.
Z-MU and Z-I	Combined these two districts. Deleted the permitted uses of General Services Establishment and Public Use, they were not defined terms; Moved Hotel/Motel to permitted; Added Automotive Equipment and Vehicle Services, Major as discretionary; Tarp Shelter may be located in this district subject to the discretion of the Development Authority.
Z-R and Z-RB	Combined these two districts

Existing Bylaw	Summary of changes
Definitions	Separated the definitions into General
Bennitions	Definitions and Use Definitions. Terms that
	are bold and italicized in the bylaw are
	general definitions. Terms that are
	Capitalized and Bold are defined uses.
Abandoned Farmstead	Deleted Abandoned Farmstead, the definition
Abandoned i annistead	and term was not used elsewhere in the
	bylaw and is self explanatory.
Building	Adding a definition for building.
Change of Use	Change of Use was combined with
Change of Ose	development definition.
Environmental Audit	Deleted Environmental Audit, Environmental
	·
Environmental Audit Report	Audit Report, Environmental Impact
Environmental Impact Assessment Environmental Impact Assessment Report	Assessment, and Environmental Impact Assessment Report. These definitions are not
Environmental impact Assessment Report	required in the land use bylaw in order to
	·
Environmentally Sensitive Areas	require them. Deleted Environmentally Sensitive Areas, not
Environmentally Sensitive Areas	required to be defined in the bylaw.
100-Year Flood	Deleted 100-Year Flood, the term adds to the
100-feat Flood	confusion of a 1:100 flood event.
Form Puilding	
Farm Building	Deleted Farm Building, the term was only used in one rule and the rule can be written in
Commete and	another manner.
Farmstead	Deleted Farmstead, if subdividing off a
	farmstead would prefer to write the rule using
Flood Friend and Floodores	a dwelling unit definition.
Flood Fringe and Floodway	Adjusted Flood Fringe and Floodway
Let Through	definitions to match the latest update.
Lot - Through	Deleted Lot – Through, the term was not
Manufactured Hama Community Facility	used in the bylaw. Combined Manufactured Home Community
Manufactured Home Community Facility	
	Facility with Manufactured Home Community
Manufacturing Major Minor	definition.
Manufacturing – Major, Minor	Combined Manufacturing with industrial
Hotal/Motal	definitions.
Hotel/Motel Multi-let Country Residential	Combined Motel with Hotel definition.
Multi-lot Country Residential	Deleted Multi – Lot Country Residential
Municipal Airport	Changed the Municipal Airport definition into an airport definition.
Aggregate Pageures Extraction	
Aggregate Resource Extraction	Combined Aggregate and Natural Resource
	Extraction, both can have similar nuisance
	and environmental impacts and can be open
Aggregate Pageuree Processing	pit.
Aggregate Resource Processing	Combined Aggregate and Natural Resource
Owner/operator Pusiness	Processing.
Owner/operator Business	Deleted owner/operator business.
Public Utility Lot	Deleted Public Utility Lot because this is a
	subdivision item.

Convenience - Retail	Combined Retail – Convenience with Retail, can regulate size through development regulation in specific districts.
Shop – Commercial, Shop – Farm, Shop - Personal	Combined Shop – Commercial, Shop – Farm and Shop - Personal
Tarp Shelter	Deleted Tarp Shelter, will classify it under
Taip Grionol	accessory building.
Topsoil	Deleted topsoil, can use common meaning.
Warehouse	Combine warehouse with industrial
	definitions.
Water Storage Tank	Deleted Water Storage Tank, can use
G	common meaning.
Yard Site Development	Deleted Yard Site Development, doubles with
•	Development definition.
Park Model	Adjusted the Park Model definition to remove
	the appearance clause as it is vague.
Campground Minor	Created one Campground definition, the
	discretion of the Development Authority
	would be better suited to determine the size
	of campground based on site context.
Confined Feeding Operation	Combined with Agricultural – Intensive 1
Extensive Agriculture	definition. An intensive agricultural use is
	generally associated with crops and/or
	animals. Development regulations in the
	district can help regulate location as well as
0-4	legislated minimum separation distances.
Cottage	Deleted Cottage as a use because it
	overlapped with a single-detached dwelling. Can limit size through regulations in the
	specific districts.
Dwelling – Multifamily	Deleted Dwelling – Multifamily, it is duplicated
Dwelling Waltharmly	with dwelling – row.
Forestry Building	Deleted Forestry Building, an Accessory
1 ordary Danding	Building would match the same definition.
Garages	Combined Garage – Attached and Garage –
	Detached with Garage definition and
	renamed Private Garage.
Hangars and Terminal Facilities	Combined Hangars and Terminal Facilities
5	with the Airport use



REQUEST FOR DECISION

Meeting: Committee of the Whole Meeting

Meeting Date: August 17, 2021

Presented By: Don Roberts, Director of Community Services

Title: Solid Waste Review

BACKGROUND / PROPOSAL:

Mackenzie County initiated a "User Pay" system at all our transfer stations commencing on March 1, 2021

The following statistics highlight the results of this change.

See attached spread sheets

- 1. Transfer Station Costumer Counts
- 2. Transfer Station Weights
- 3. Rural Residential Bin Pick-up

Administration would also like to discuss the requirement of Rural Waste Transfer stations.

OPTIONS & BENEFITS:

Committee of the Whole has the following procedural options:

- 1. Receive the presentation for information.
- 2. Refer to administration for further review.
- 3. Make a recommendation to Council for further action.

COSTS & SOURCE OF FUNDING:

Nil

SUSTAINABILITY PLAN:

CO	MMUNICATION / F	PUBLIC	PARTICIPAT	ΓΙΟΝ:	
<u>POI</u>	LICY REFERENCE	<u>:S:</u>			
RE	COMMENDED AC	TION:			
V	Simple Majority		Requires 2/3		Requires Unanimous

That the Solid Waste Review be received for information.

Residential Bin Pick-up

	Dak	entures	Jake's	isposal	38 ¹ ,	nast ^e			Į	ъ́S		
Month	Contract	1 yard	3 Yard	6 Yard	3 Yard	6 Yard	Total Costumers	2 Yard	3 Yard	4 Yard	6 Yard	8 yard
January	1062	95	128		54	26	325	17	11	75	38	3
February	1079	95	130		74	30	323	18	9	62	33	3
March	1091	129	136		71	30	326	21	10	77	36	2
April	1116	137	142		66	40	326	14	7	81	43	3
May	1120	146	142		105	51	344	25	13	98	71	2
June	1133	145	142		104	46						
July			142									
August												
Septemb	er											
October												
Novemb	er											
Decembe	er											

2 Yard - \$9.75 3 Yard - \$14.59 4 yard - \$19.50 6 Yard - \$29.25 8 Yard - 39.00

.0625 ton per Yard @ \$78 per ton

Transfer Station Customer Count 2020

	Jan	Feb	Mar	Apr	May	Jun	Jul	Aug	Sep	Oct	Nov	Dec	Total
Bluehills	77	81	78	178	217	124	123	122	118	180	74	97	1469
Blumenort	93	116	124	196	318	184	184	194	186	193	127	129	2044
ВНР	130	122	150	221	293	228	206	228	185	218	168	184	2333
Fort Vermilion	601	683	643	771	826	959	920	1056	800	1006	540	497	9302
La Crete	1304	1557	1582	2279	3495	2306	2628	2495	2211	2434	1554	1909	25754
Rocky Lane	81	84	78	154	224	174	184	172	177	175	85	87	1675
Zama	31	35	32	24	30	35	42	37	34	29	29	24	382
Total	2317	2678	2687	3823	5403	4010	4287	4304	3711	4235	2577	2927	42959

	Jan	Feb	Mar	Apr	May	Jun	Jul	Aug	Sep	Oct	Nov	Dec	Total
Bluehills	88	93	27	22	33	36	30						329
Blumenort	151	142	34	43	49	49	64						532
ВНР	181	186	51	37	51	29	40						575
Fort Vermilion	631	542	112	172	246	228	230						2161
La Crete	1936	1402	305	404	615	568	636						5866
Rocky Lane	125	88	34	33	57	50	68						455
Zama	31	30	7	5	6	12	25						116
Total	3143	2483	570	716	1057	972	1093	0	0	0	0	0	10034

Waste Hauled from Transfer Staitions - Total Weights (Ton) 2020

	Jan	Feb	Mar	Apr	May	Jun	Jul	Aug	Sep	Oct	Nov	Dec	Total
Bluehills	5.439	3.399	2.476	8.726	27.068	11.71	9.735	11.939	11.731	9.074	6.078	7.146	114.521
Blumenort	5.814	6.02	5.928	13.977	21.097	10.929	10.536	8.54	9.85	13.256	6.401	7.773	120.121
BHP	6.177	1.833	3.188	10.715	17.623	13.96	10.228	16.686	8.19	13.638	4.373	8.777	115.388
Fort Vermilion	15.071	15.594	19.21	20.134	25.569	39.216	23.744	34.819	31.234	30.287	21.944	25.632	302.454
La Crete	69.579	77.725	79.591	112.912	185.821	146.649	127.781	125.772	137.801	133.358	87.093	109.972	1394.05
Rocky Lane	8.003	8.919	14.063	17.805	18.231	20.821	22.322	12.83	21.091	18.82	7.55	15.285	185.74
Zama	1.456	4.49	0.52	0	0	0	4.72	0.624	0	0	0	0.584	12.394
Total	111.539	117.98	124.976	184.269	295.409	243.285	209.066	211.21	219.897	218.433	133.439	175.169	2244.67

	Jan	Feb	Mar	Apr	May	Jun	Jul	Aug	Sep	Oct	Nov	Dec	Total
Bluehills	6.872	4.432	0	9	1.23								21.534
Blumenort	5.418	10.487	3.943	2.434	4.426								26.708
ВНР	5.126	6.222	2.514	2.598	4.868								21.328
Fort Vermilion	23.099	13.708	12.48	9.831	23.727								82.845
La Crete	81.518	79.472	67.722	86.973	89.708								405.393
Rocky Lane	10.394	11.195	2.796	4.686	1.68								30.751
Zama	0	0	0	0	3.13								3.13
Total	132.427	125.516	89.455	115.522	128.769	0	0	0	0	0	0	0	591.689



REQUEST FOR DECISION

Meeting: Committee of the Whole Meeting

Meeting Date: August 17, 2021

Presented By: Jennifer Batt, Director of Finance

Title: Cheque Registers – July 12 – August 13, 2021

Electronic Funds Transfers July , 2021

BACKGROUND / PROPOSAL:

At the request of Council cheque registers are to be viewed by Council during Committee of the Whole meetings.

All invoices are authorized by Managers, Directors, and or the CAO in accordance with the Purchasing Policy. Cheques are released on a bi-weekly basis unless otherwise required for operational needs. Copies of the July 12 – August 13, 2021 cheque registers, and Electronic Funds Transfers for July,2021 will be available on meeting day.

OPTIONS & BENEFITS:

Administration will continue to present all new cheque registers at each Committee of the Whole meeting.

COSTS & SOURCE OF FUNDING:

2021 Budget.

SUSTAINABILITY PLAN:

N/A

COMMUNICATION / PUBLIC PARTICIPATION:

N/A

POLICY REFERENCES:

Policy FIN025 Purchasing Authority Directive and Tendering Process

Transfers for July,2021 be received for information.

REC	COMMENDED ACTIO	<u>N:</u>			
$\overline{\checkmark}$	Simple Majority		Requires 2/3		Requires Unanimous
That	the cheque registers	fror	n July 12 – August	13, 2	2021, and Electronic Funds



REQUEST FOR DECISION

Meeting: Committee of the Whole

Meeting Date: August 17, 2021

Presented By: Jennifer Batt, Director of Finance

Title: MasterCard Statements – June 2021

BACKGROUND / PROPOSAL:

Mastercard statements are reviewed by Council at the Committee of the Whole Meetings.

A copy of the June 2021 MasterCard statements will be made available at the meeting.

OPTIONS & BENEFITS:

COSTS & SOURCE OF FUNDING:

2021 Operating Budget.

SUSTAINABILITY PLAN:

N/A

COMMUNICATION / PUBLIC PARTICIPATION:

N/A

POLICY REFERENCES:						
Policy FIN028 Credit Card Use						
RECOMMENDED ACTION:						
$\overline{\checkmark}$	Simple Majority		Requires 2/3		Requires Unanimous	

That the MasterCard statements for June 2021 be received for information.